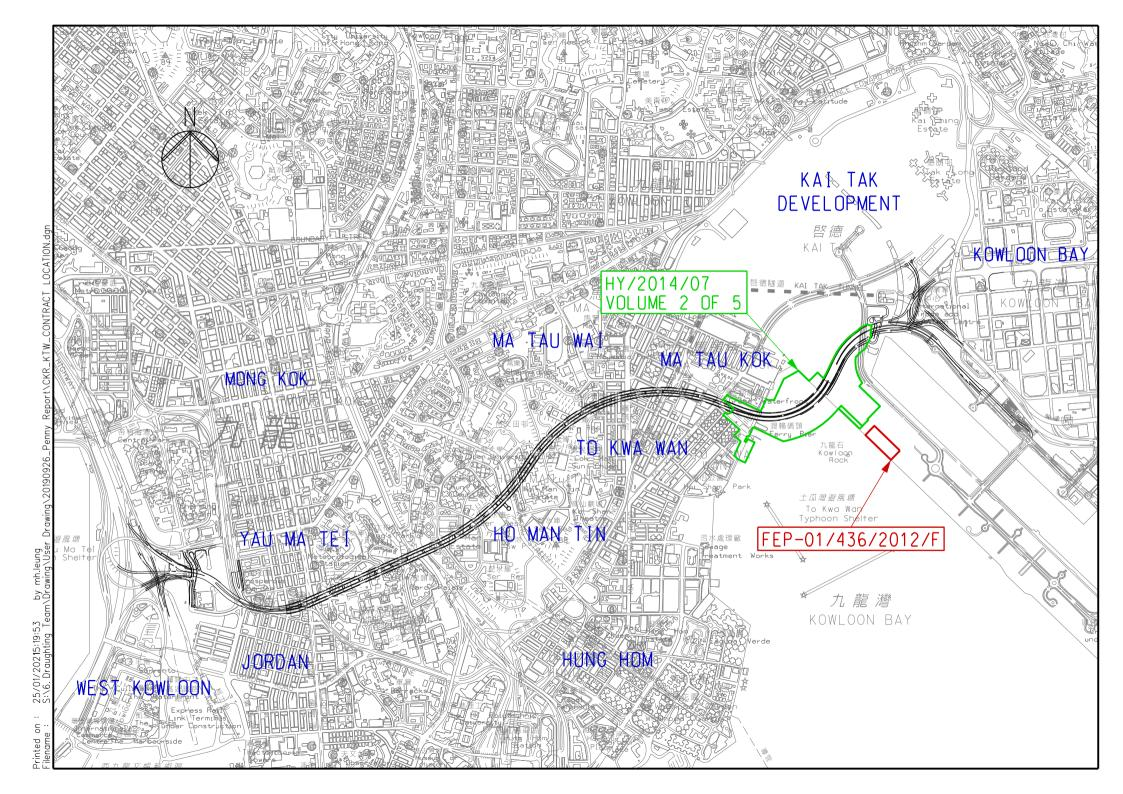
Vol. 2 of 5 FEP-01/457/2013/C & FEP-01/436/2012/F Central Kowloon Route Kai Tak West Contract No. HY/2014/07 September 2021







Environmental Permit No. EP-457/2013/D

Central Kowloon Route

Independent Environmental Checker Verification

Works Contract:	Kai Tak West (HY/2014/07)
-----------------	---------------------------

Reference Document/Plan

Document/Plan to be Certified/ Verified:	Monthly EM&A Report No.42 (September 2021)
Date of Report:	October 2021 (Rev. 0)
Date received by IEC:	12 October 2021

Reference EP Condition

Environmental Permit Condition:

Submission of Monthly EM&A Report of the Project

3.4 Four hard copies and one electronic copy of monthly EM&A Report shall be submitted to the Director within 2 weeks after the end of each reporting month throughout the entire construction period. The EM&A Reports shall include a summary of all non-compliance. The submissions shall be certified by the ET Leader and verified by the IEC as complying with the requirements as set out in the EM&A Manual before submission to the Director. Additional copies of the submission shall be provided to the Director upon request by the Director.

3.4

IEC Verification

I hereby verify that the above referenced document/plan complies with the above referenced condition of EP-457/2013/D and FEP-01/457/2013/C.

Mandy 20.

Ms Mandy To Independent Environmental Checker Date:

12 October 2021

Our ref: 0436942_IEC Verification Cert_KTW_Monthly EM&A Rpt No.42.docx



Gammon Construction Limited

Central Kowloon Route

Works Contract HY/2014/07 – Central Kowloon Route – Kai Tak West

Monthly EM&A Report for September 2021

[October 2021]

	Name	Signature
Prepared & Checked:	Barry Ho	Ao.
Reviewed, Approved & Certified:	Y T Tang	Carattalis

Version: 0

Date: 12 October 2021

Disclaimer

This Environmental Monitoring and Audit Report is prepared for Gammon Construction Limited and is given for its sole benefit in relation to and pursuant to Contract HY/2014/07 and may not be disclosed to, quoted to or relied upon by any person other than Gammon Construction Limited without our prior written consent. No person (other than Gammon Construction Limited into whose possession a copy of this report comes may rely on this plan without our express written consent and Gammon Construction Limited may not rely on it for any purpose other than as described above.

AECOM Asia Co. Ltd. 12/F, Grand Central Plaza, Tower 2, 138 Shatin Rural Committee Road, Shatin, NT, Hong Kong Tel: (852) 3922 9000 Fax: (852) 2317 7609 www.aecom.com

Table of Contents

EXECU	TIVE SUMMARY
1	INTRODUCTION6
1.1 1.2	Purpose of the Report6 Report Structure6
2	PROJECT INFORMATION7
2.1 2.2 2.3 2.4 2.5	Background 7 Site Description 7 Construction Programme and Activities 8 Project Organization 9 Status of Environmental Licences, Notification and Permits 10
3	ENVIRONMENTAL MONITORING REQUIREMENTS11
3.1 3.2 3.3	Construction Dust Monitoring
4	IMPLEMENTATION STATUS OF ENVIRONMENTAL MITIGATION MEASURES17
5	MONITORING RESULTS
5.1 5.2 5.3 5.4	Construction Dust Monitoring
6	ENVIRONMENTAL SITE INSPECTION AND AUDIT20
7	ENVIRONMENTAL NON-CONFORMANCE22
7.1 7.2 7.3 7.4	Summary of Monitoring Exceedances
8	FUTURE KEY ISSUES
8.1 8.2 8.3	Construction Programme for the Next Three Months
9	CONCLUSIONS AND RECOMMENDATIONS
9.1 9.2	Conclusions24 Recommendations24

List of Tables

Table 2.1	Construction Activities in the reporting month	8
Table 2.2	Contact Information of Key Personnel	
Table 2.3	Status of Environmental Licenses, Notifications and Permits	10
Table 3.1	Air Quality Monitoring Equipment	11
Table 3.2	Location of Construction Dust Monitoring Station	11
Table 3.3	Noise Monitoring Parameters, Frequency and Duration	14
Table 3.4	Noise Monitoring Equipment for Regular Noise Monitoring	14
Table 3.5	Noise Monitoring Stations during Construction Phase	14
Table 3.6	Noise Monitoring Parameters, Frequency and Duration	
Table 4.1	Status of Required Submission under Environmental Permit	17
Table 5.1	Summary of 24-hour TSP Monitoring Result in the Reporting Period	18
Table 5.2	Summary of 1-hour TSP Monitoring Result in the Reporting Period	18
Table 5.3	Summary of Construction Noise Monitoring Results in the Reporting Period	18
Table 6.1	Observations and Recommendations of Site Audit	20
Table 6.2	Reminders and Recommendations of Site Audit	21
Table 8.1	Construction Activities in the coming three months	23

List of Figures

Figure 1.1	Site Layout Plan
Figure 3.1	Location of Air Quality Monitoring Station
Figure 3.2	Locations of Noise Monitoring Station

List of Appendices

- Appendix B Project Organization Structure
- Appendix C Implementation Schedule of Environmental Mitigation Measures
- Appendix D Summary of Action and Limit Levels
- Appendix E Calibration Certificates of Equipment
- Appendix F EM&A Monitoring Schedules
- Appendix G Air Quality Monitoring Results and their Graphical Presentations
- Appendix H Noise Monitoring Results and their Graphical Presentations
- Appendix I Event and Action Plan
- Appendix J Cumulative Statistics on Complaints, Notification of Summons and Successful Prosecutions
- Appendix K Monthly Summary Waste Flow Table
- Appendix L Shatin to Central Link (Hung Hom Admiralty Section) Kai Tak Barging Facility under FEP-01/436/2012/F Monthly EM&A Report for September 2021

EXECUTIVE SUMMARY

Central Kowloon Route – Kai Tak West (CKR-KTW; Contract No. HY/2014/07) (hereafter called "the Project") covers part of the construction of the Central Kowloon Route (CKR).

The Project comprises the follow works:

- 50x30m access shaft with noise enclosure at Ma Tau Kok (MTK);
- 100m long cut-and-cover (C&C) tunnel at MTK;
- Demolition and re-provisioning of MTK Public Pier;
- 160m long underwater tunnel (UWT) (Stage 1);
- 210m long UWT (Stage 2);
- 60m long C&C tunnel at Kai Tak;
- 130m long depressed road and 200m long underpass at Kai Tak;
- 390m long underground tunnel ventilation adit at Kai Tak;
- Seawall demolition and construction of new landing steps; and
- Barging Point enclosure and conveyor system.

The EM&A programme commenced on 4 April 2018. The impact EM&A for the Project includes air quality and noise monitoring.

This is the 42nd monthly EM&A Report presenting the EM&A works carried out during the period between 1 and 30 September 2021. As informed by the Contractor, major activities in the reporting period were:

Locations	Site Activities	
Kai Tak	 Wall and roof slab construction at cut & cover, underpass and depressed road; Backfilling and removal of ELS at Underpass and depressed road; Waterproof works at depressed road; Drainage construction at cut & cover; Dismantle of working platform" 	
Ma Tau Kok	 TTM implementation; Trial trench for piling works; Pre-grouting works for pipe piling works for MTK C&C Tunnel; Pipe pilling works for MTK C&C tunnel 	
Kowloon Bay	 Seawall Reinstatement at Stage 1 UWT; Construction of remaining bulkhead wall at Stage 1 UWT; Pipe pile removal at Stage 1 UWT; Stage 1 Marine Platform Removal for Stage 2 UWT; Piling Works for Stage 2 UWT; Erect Marine Platform for Stage 2 UWT; Marine King Post and Access Platform Construction. 	

Breaches of Action and Limit Levels for Air Quality

All 24-hour TSP result was below the Action and Limit Levels at all monitoring locations in the reporting month.

All 1-hour TSP result was below the Action and Limit Levels at all monitoring locations in the reporting month.

Breaches of Action and Limit Levels for Noise

Two (2) noise-related complaints were received in the reporting month. Based on the investigation results from finalized investigation reports, it was concluded that:

- (i) Proper implementation of noise mitigation measures was implemented by the Contractor at Ma Tau Kok to comply with the requirement of the approved Construction Noise Mitigation Measures Plan such as acoustic sheet barrier on the specific Powered Mechanical Equipment, and Quality PME were used to conduct the construction works.
- (ii) The percussive piling method, pile type and time conducted were complied with the CNP (No.: PP-RE0027-21) at the Stage 2 Underwater Tunnel.
- (iii) Based on the monitoring results on September 2021, all readings were recorded under the criteria stipulated in EIAO-TM.

Regular Noise Monitoring

No exceedance of Limit level of noise was recorded in the reporting month.

Complaint, Notification of Summons and Successful Prosecution

Three (3) environmental related complaints were received in the reporting month as follows:

Date received	Complaint No.	Parameter	Status
18 September 2021 (Referred by the Gammon Construction Limited on 20 September 2021)	EC-041-CKRKTW20210918_01_C084	Noise, Air (Dust) and Air (Odor)	Closed
17&18 September 2021 (Referred by Gammon Construction Limited on 21 September 2021)	EC-042- KRKTW20210917_01_C083	Noise	Closed
29 September 2021 (Referred by Gammon Construction Limited on 5 October 2021)	EC-043-CKRKTW20210614_01_C085 (EPD ref.: K10/RE/00023313-21)	Water	Under investigation and will be provided in subsequent Monthly EM&A Report

No notification of summons and successful prosecution were received in the reporting month.

Reporting Changes

No report changes in the reporting period.

Future Key Issues

Key issues to be considered in the next three months included:

Locations	Site Activities
	 Wall and roof slab construction at cut & cover and underpass; Backfilling works and ELS removal at underpass and depressed road;
Kai Tak	 Dismantle of working platform; Drainage construction at cut & cover; Waterproof works at depressed road.
Ma Tau Kok	 TTM implementation; Pre-grouting works for pipe piling works of MTK C&C Tunnel Pipe piling works for cut and cover tunnel;
Kowloon Bay	 Seawall Reinstatement at Stage 1 UWT; Construction of remaining bulkhead wall at Stage 1 UWT; Stage 1 Marine Platform Removal for Stage 2 UWT; Pipe pile and sheet pile removal at Stage 1 UWT; Piling Works at Stage 2 UWT; Marine King Post and Access Platform Construction; Temporary Reclamation & Wall Tie Installation at Stage 2 UWT

Potential environmental impacts arising from the above construction activities are mainly associated with construction dust, construction noise, water pollution control, and waste management.

1 INTRODUCTION

Gammon Construction Limited was commissioned by the Highways Department as the Civil Contractor for Works Contract HY/2014/07. AECOM Asia Company Limited (AECOM) was appointed by Gammon Construction Limited as the Environmental Team (ET) to undertake the Environmental Monitoring and Audit (EM&A) programme during construction phase of the Project.

1.1 Purpose of the Report

1.1.1 This is the 42nd monthly EM&A Report which summaries the impact monitoring results and audit findings for the Project during the reporting period between 1 and 30 September 2021.

1.2 Report Structure

- 1.2.1 This monthly EM&A Report is organized as follows:
 - Section 1: Introduction
 - Section 2: Project Information
 - Section 3: Environmental Monitoring Requirement
 - Section 4: Implementation Status of Environmental Mitigation Measures
 - Section 5: Monitoring Results
 - Section 6: Environmental Site Inspection and Audit
 - Section 7: Environmental Non-conformance
 - Section 8: Future Key Issues
 - Section 9: Conclusions and Recommendations

2 **PROJECT INFORMATION**

2.1 Background

- 2.1.1 CKR is a dual 3-lane trunk road across central Kowloon linking the West Kowloon in the west and the Kai Tak Development (KTD) in the east. The CKR will be about 4.7 km long with an underground tunnel section of about 3.9 km long, in particular, there will be an underwater tunnel of about 370 m long in Kowloon Bay to the north of the To Kwa Wan Typhoon Shelter. It will connect the West Kowloon Highway at Yau Ma Tei Interchange with the road network at Kowloon Bay and the future Trunk Road T2 at KTD which will connect to the future Tseung Kwan O Lam Tin Tunnel (TKO-LTT) and Cross Bay Link (CBL). CKR, Trunk Road T2 and TKO-LTT will form a strategic highway link, namely Route 6, connecting West Kowloon and Tseung Kwan O. In addition, 3 ventilation buildings, which will be located in Ya Ma Tei, Ho Man Tin and ex-Kai Tak airport area, are proposed to ensure acceptable air quality within the tunnel.
- 2.1.2 The Environmental Impact Assessment (EIA) Report for Central Kowloon Route (Register No.: AEIAR-171/2013) was approved on 11 July 2013 under the Environmental Impact Assessment Ordinance (EIAO). Following the approval of the EIA Report, an Environmental Permit (EP) for CKR was granted on 9 August 2013 (EP No.: EP- 457/2013) for the construction and operation. Variation of EP (VEP) was subsequently applied and the latest EP (EP No. EP-457/2013/D) was issued by the Director of Environmental Protection (DEP) on 15 June 2021. Further Environmental Permit (EP No. FEP-01/457/2013/C) for CKR Kai Tak West was issued on 28 February 2018.
- 2.1.3 The construction of the CKR had been divided into different sections. This Work Contract HY/2014/07 Kai Tak West (KTW) ("The Project") will include a road which is a trunk road, including new roads, and major extensions or improvements to existing roads; a road fully enclosed by decking above and by structure on the sides for more than 100 m; and reclamation works (including associated dredging works) more than 1 ha in size and a boundary of which is less than 100 m from an existing residential area.
- 2.1.4 The site layout plan of the Project is shown in **Figure 1.1**.

2.2 Site Description

- 2.2.1 The major construction activities under this Project include:
 - (a) construction of approximately 160m long cut-and-cover tunnel and 370m long underwater tunnel between the tunnel section at Ma Tau Kok and the depressed road of the CKR within Kai Tak Development;
 - (b) reconstruction of the seawall at Ma Tau Kok public pier, and the sloping seawall at the Former Kai Tak Airport Runway;
 - (c) construction of approximately 125m long depressed road and 200m long underpass of the CKR within Kai Tak Development;
 - (d) construction of approximately 360m long underground tunnel ventilation adit of the CKR;
 - (e) reconstruction of Kowloon City Ferry Pier Public Transport Interchange; and
 - (f) other associated works.

2.3 Construction Programme and Activities

2.3.1 The major construction activities undertaken in the reporting month are summarized in **Table 2.1**.

Locations	Site Activities
Kai Tak	 Wall and roof slab construction at cut & cover, underpass and depressed road; Backfilling and removal of ELS at Underpass and depressed road; Waterproof works at depressed road; Drainage construction at cut & cover; Dismantle of working platform
Ma Tau Kok	 TTM implementation; Trial trench for piling works; Pre-grouting works for pipe piling works for MTK C&C Tunnel; Pipe pilling works for MTK C&C tunnel
Kowloon Bay	 Seawall Reinstatement at Stage 1 UWT; Construction of remaining bulkhead wall at Stage 1 UWT; Pipe pile removal at Stage 1 UWT; Stage 1 Marine Platform Removal for Stage 2 UWT; Piling Works for Stage 2 UWT; Erect Marine Platform for Stage 2 UWT; Marine King Post and Access Platform Construction.

Table 2.1 Construction Activities in the reporting month

2.3.2 The construction programme is presented in **Appendix A**.

2.4 Project Organization

2.4.1 The project organization structure is shown in **Appendix B**. The key personnel contact names and numbers for the Project are summarized in **Table 2.2**.

Table 2.2	Contact Information of Key Personnel
-----------	--------------------------------------

Party	Role	Position	Name	Telephon e	Fax
Arup-Mott MacDonald Joint Venture	Residential Engineer (ER)	Engineer's Representative	Mr. Jeffrey Lau	2268 3640	2268 3954
ERM	Independent Environmental Checker (IEC)	Independent Environmental Checker	Ms. Mandy To	2271 3313	2723 5660
	Gammon Contractor	Contracts Manager	Mr. Alan Yan	2516 8823	2516 6260
Gammon		Environmental Manager	Ms Michelle Tang	9267 8866	2516 6260
AECOM	Contractor's Environmental Team (ET)	ET Leader	Mr. Y T Tang	3922 9393	2317 7609

2.5 Status of Environmental Licences, Notification and Permits

2.5.1 Relevant environmental licenses, permits and/or notifications on environmental protection for this Project and valid in the reporting month are summarized in **Table 2.3**.

Table 2.3 Status of Environmental Licenses, Notifications and Permits

Permit / License	Valid	Period	_				
No. / Notification/ Reference No.	From	То	Status	Remarks			
Further Environmental Permit							
FEP-01/457/2013/C	28 Feb 2018	End of Project	Valid				
Wastewater Discharge License							
WT00030290-2018	22 Mar 2018	31 May 2023	Valid	Ma Tau Kok			
WT00030668-2018	27 Apr 2018	30 Apr 2023	Valid	Site Office at Kai Tak West			
WT00030358-2018	27 Apr 2018	30 Apr 2023	Valid	Kai Tak West			
WT00030330-2018	27 Apr 2018	30 Apr 2023	Valid	Kowloon Bay			
Construction Noise I	Permit						
GW-RE0732-21	3 Aug 2021	2-Feb-2022	Valid	General Works at Ma Tau Kok			
GW-RE0658-21	11 Jul 2021	10 Jan 2022	Valid	General Works at Kai Tak			
GW-RE0474-21	21 May 2021	20 Nov 2021	Valid	ELS Removal at Stage 1 UWT			
PP-RE0027-21	2 Aug 2021	31 Jan 2022	Valid	Percussive Piling at Stage 2 Underwater Tunnel			
GW-RE0259-21	1 Apr 2021	30 Sep 2021	Valid until 30 Sep 2021	Kai Tak Haul Road			
Chemical Waste Pro	ducer Registra	tion					
5118-247-G2347-47	30 Jan 2018	End of Project	Valid				
5118-247-G2347-48	30 Jan 2018	End of Project	Valid				
Marine Dumping Per	mit						
Billing Account for C	onstruction W	aste Disposal					
7029909	22 Jan 2018	End of Project	Account Active				
7031949	27 Aug 2021	25 Nov 2021	Account Active	Billing Account for Disposal of Construction Waste (by vessels)			
Notification Under A	ir Pollution Cor	ntrol (Constructi	on Dust) Regulation				
429442	5 Jan 2018	5 Jul 2025	Notified				

3 ENVIRONMENTAL MONITORING REQUIREMENTS

3.1 Construction Dust Monitoring

Monitoring Requirements

3.1.1 In accordance with the approved EM&A Manual, measurement of 24-hour and 1-hour Total Suspended Particulates (TSP) level at the designated air quality monitoring station is required. Impact 24-hour TSP monitoring should be carried out for at least once every 6 days, and 1-hour TSP monitoring should be done at least 3 times every 6 days while the highest dust impact is expected. The Action and Limit Levels of the air quality monitoring is provided in **Appendix D**.

Monitoring Equipment

- 3.1.2 24-hour TSP air quality monitoring was performed using High Volume Sampler (HVS) located at the designated monitoring station. The HVS meets all the requirements of the EM&A Manual.
- 3.1.3 A portable direct reading dust meter was used to carry out the 1-hour TSP monitoring.
- 3.1.4 Brand and model of the equipment is given in **Table 3.1**.

Table 3.1Air Quality Monitoring Equipment

Equipment	Brand and Model
High Volume Sampler (24-hour TSP)	Tisch Total Suspended Particulate Mass Flow Controlled High Volume Air Sampler (Model No. TE-5170)
Calibration Kit (24-hour TSP)	TISCH Environmental Orifice (Model TE-5025A)
Portable direct reading dust meter (1-hour TSP)	Sibata Digital Dust Monitor (Model No. LD-3)

Monitoring Locations

3.1.5 The monitoring station for construction dust monitoring pertinent to the Project has been identified based on the approved EM&A Manual for the Project. The location of the construction dust monitoring station is summarized in **Table 3.2** and shown in **Figure 3.1**.

Table 3.2Location of Construction Dust Monitoring Station

Location	Monitoring Station	Description
E-A14a ^[1]	Block B of Merit Industrial Centre	Rooftop (13/F)

Note:

[1] The air monitoring station proposed in the EM&A Manual (i.e. Wyler Gardens with ID: E-A14) was not available for impact dust monitoring, therefore impact monitoring was conducted at E-A14a as an alternative which was agreed by the ER, IEC and EPD.

Monitoring Methodology

- 3.1.6 24-hour TSP Monitoring
 - (a) The HVS was installed in the vicinity of the air sensitive receivers. The following criteria were considered in the installation of the HVS as far as practicable: -
 - (i) A horizontal platform with appropriate support to secure the sampler against gusty wind was provided.
 - (ii) Two samplers should not be placed less than 2m apart from each other;
 - (iii) The distance between the HVS and any obstacles, such as buildings, was at least twice the height that the obstacle protrudes above the HVS.
 - (iv) A minimum of 2 meters separation from walls, parapets and penthouse for rooftop sampler.

- (v) A minimum of 2 meters separation from any supporting structure, measured horizontally is required.
- (vi) No furnace or incinerator flues nearby.
- (vii) Airflow around the sampler was unrestricted.
- (viii) The sampler was located more than 20 meters from any dripline.
- (ix) Any wire fence and gate, required to protect the sampler, did not obstruct the monitoring process.
- (x) Permission was obtained to set up the samplers and access to the monitoring station.
- (xi) A secured supply of electricity was obtained to operate the sampler.
- (b) Preparation of Filter Papers
 - (i) Glass fibre filters, G810 were labelled and sufficient filters that were clean and without pinholes were selected.
 - (ii) All filters were equilibrated in the conditioning environment for 24 hours before weighing. The conditioning environment temperature was around 25 °C and not variable by more than ±3 °C; the relative humidity (RH) was < 50% and not variable by more than ±5%. A convenient working RH was 40%.
 - (iii) All filter papers were prepared and analysed by ALS Technichem (HK) Pty Ltd., which is a HOKLAS accredited laboratory and has comprehensive quality assurance and quality control programmes.
- (c) Field Monitoring
 - (i) The power supply was checked to ensure the HVS works properly.
 - (ii) The filter holder and the area surrounding the filter were cleaned.
 - (iii) The filter holder was removed by loosening the four bolts and a new filter, with stamped number upward, on a supporting screen was aligned carefully.
 - (iv) The filter was properly aligned on the screen so that the gasket formed an airtight seal on the outer edges of the filter.
 - (v) The swing bolts were fastened to hold the filter holder down to the frame. The pressure applied was sufficient to avoid air leakage at the edges.
 - (vi) Then the shelter lid was closed and was secured with the aluminium strip.
 - (vii) The HVS was warmed-up for about 5 minutes to establish run-temperature conditions.
 - (viii) A new flow rate record sheet was set into the flow recorder.
 - (ix) On site temperature and atmospheric pressure readings were taken and the flow rate of the HVS was checked and adjusted at around 1.3 m³/min, and complied with the range specified in the EM&A Manual (i.e. 0.6-1.7 m³/min).
 - (x) The programmable digital timer was set for a sampling period of 24 hrs, and the starting time, weather condition and the filter number were recorded.
 - (xi) The initial elapsed time was recorded.
 - (xii) At the end of sampling, on site temperature and atmospheric pressure readings were taken and the final flow rate of the HVS was checked and recorded.
 - (xiii) The final elapsed time was recorded.
 - (xiv) The sampled filter was removed carefully and folded in half length so that only surfaces with collected particulate matter were in contact.
 - (xv) It was then placed in a clean envelope and sealed.
 - (xvi) All monitoring information was recorded on a standard data sheet.
 - (xvii) Filters were then sent to ALS Technichem (HK) Pty Ltd. for analysis.
- (d) Maintenance and Calibration
 - (i) The HVS and its accessories were maintained in good working condition, such as replacing motor brushes routinely and checking electrical wiring to ensure a continuous power supply.
 - (ii) HVSs were calibrated using TE-5025A Calibration Kit upon installation and thereafter at bi-monthly intervals.
 - (iii) Calibration certificate of the TE-5025A Calibration Kit and the HVSs are provided in **Appendix E**.

- 3.1.7 1-hour TSP Monitoring
 - (a) Measuring Procedures

The measuring procedures of the 1-hour dust meter are in accordance with the Manufacturer's Instruction Manual as follows:

- (i) Turn the power on.
- (ii) Close the air collecting opening cover.
- (iii) Push the "TIME SETTING" switch to [BG]
- (iv) Push "START/STOP" switch to perform background measurement for 6 seconds.
- (v) Turn the knob at SENSI ADJ position to insert the light scattering plate.
- (vi) Leave the equipment for 1 minute upon "SPAN CHECK" is indicated in the display.
- (vii) Push "START/STOP" switch to perform automatic sensitivity adjustment. This measurement takes 1 minute.
- (viii) Pull out the knob and return it to MEASURE position.
- (ix) Push the "TIME SETTING" switch the time set in the display to 3 hours.
- (x) Lower down the air collection opening cover.
- (xi) Push "START/STOP" switch to start measurement.
- (b) Maintenance and Calibration
 - The 1-hour TSP meter was calibrated at 1-year intervals against a continuous particulate TEOM Monitor, Series 1400ab. Calibration certificates of the Laser Dust Monitors are provided in Appendix E.

Monitoring Schedule for the Reporting Month

3.1.8 The schedule for environmental monitoring in September 2021 is provided in Appendix F.

3.2 Construction Noise Monitoring

Monitoring Requirements

3.2.1 In accordance with the EM&A Manual, impact noise monitoring should be conducted for at least once a week during the construction phase of the Project. **Table 3.3** summarizes the monitoring parameters, frequency and duration of impact noise monitoring. The Action and Limit Levels of the noise monitoring is provided in **Appendix D**.

Table 3.3Noise Monitoring Parameters, Frequency and Duration

Parameter and Duration	Frequency
30-mins measurement at each monitoring station between 0700 and 1900 on normal weekdays. L_{eq} , L_{10} and L_{90} would be recorded.	At least once per week

Monitoring Equipment

3.2.2 Noise monitoring was performed using sound level meter at each designated monitoring station. The sound level meters deployed comply with the International Electrotechnical Commission Publications (IEC) 651:1979 (Type 1) and 804:1985 (Type 1) specifications. Acoustic calibrator was deployed to check the sound level meters at a known sound pressure level. Brand and model of the equipment is given in **Table 3.4**.

Table 3.4 Noise Monitoring Equipment for Regular Noise Monitoring

Equipment	Brand and Model
Integrated Sound Level Meter	B&K (Model No. 2250 & 2270)
Acoustic Calibrator	Rion (Model No. NC-74) & B&K (Model No. 4231)

Monitoring Locations

3.2.3 The monitoring stations for construction noise monitoring pertinent to the Project have been identified based on the approved EM&A Manual for the Project. Locations of the noise monitoring stations are summarized in **Table 3.5** and shown in **Figure 3.2**.

Table 3.5 Noise Monitoring Stations during Construction Phase

Location	Monitoring Station	Description	Measurement
E-N12a [1]	19 Hing Yan Street	Rooftop (9/F)	Façade
E-N21a [1]	Block B of Merit Industrial Centre	Rooftop (13/F)	Free field ^[2]

Notes:

 The noise monitoring stations proposed in the EM&A Manual (i.e. Grand Waterfront Tower 3 with ID: E-N12 and Hang Chien Court Block J with ID: E-N21) were not available for impact noise monitoring, therefore impact monitoring was conducted at E-N12a and E-N21a as an alternative which was agreed by the ER, IEC and EPD.
 A correction of +3 dB(A) was made to the free field measurements.

Monitoring Parameters, Frequency and Duration

3.2.4 **Table 3.6** summarizes the monitoring parameters, frequency and duration of impact noise monitoring.

Table 3.6 Noise Monitoring Parameters, Frequency and Duration

Location	Parameter and Duration	Frequency
E-N12a and E-N21a	30-mins measurement at each monitoring station between 0700 and 1900 on normal weekdays. Leq, L ₁₀ and L ₉₀ would be recorded.	At least once per week

Monitoring Methodology

- 3.2.5 Monitoring Procedure
 - (a) The sound level meter was set on a tripod at a height of 1.2 m above the ground.
 - (b) Façade measurement was made at E-N12a.
 - (c) Free field measurements was made at monitoring location E-N21a. A correction of +3 dB(A) shall be made to the free field measurements.
 - (d) The battery condition was checked to ensure the correct functioning of the meter.
 - (e) Parameters such as frequency weighting, the time weighting and the measurement time were set as follows:
 - (i) frequency weighting
 - (ii) time weighting: Fast
 - (iii) time measurement: L_{eq(30-minutes)} during non-restricted hours i.e. 0700 1900 on normal weekdays.
 - (f) Prior to and after each noise measurement, the meter was calibrated using the acoustic calibrator for 94 dB(A) at 1000 Hz. If the difference in the calibration level before and after measurement was more than 1 dB(A), the measurement would be considered invalid and repeat of noise measurement would be required after re-calibration or repair of the equipment.
 - (g) During the monitoring period, the L_{eq}, L₁₀ and L₉₀ were recorded. In addition, site conditions and noise sources were recorded on a standard record sheet.
 - (h) Noise measurement was paused during periods of high intrusive noise (e.g. dog barking, helicopter noise) if possible. Observations were recorded when intrusive noise was unavoidable.
 - (i) Noise monitoring was cancelled in the presence of fog, rain, wind with a steady speed exceeding 5m/s, or wind with gusts exceeding 10m/s.
- 3.2.6 Maintenance and Calibration
 - (a) The microphone head of the sound level meter was cleaned with soft cloth at regular intervals.
 - (b) The meter and calibrator were sent to the supplier or HOKLAS laboratory to check and calibrate at yearly intervals.
 - (c) Calibration certificates of the sound level meters and acoustic calibrators are provided in **Appendix E**.

Monitoring Schedule for the Reporting Month

3.2.7 The schedule for environmental monitoring in September 2021 is provided in Appendix F.

3.3 Landscape and Visual

3.3.1 As per the EM&A Manuals, the landscape and visual mitigation measures shall be implemented and site inspections should be undertaken once every two weeks during the construction period. A summary of the implementation status is presented in **Section 6**.

4 IMPLEMENTATION STATUS OF ENVIRONMENTAL MITIGATION MEASURES

4.1.1 The Contractor has implemented environmental mitigation measures and requirements as stated in the EIA Reports, the EP and EM&A Manuals. The implementation status of the environmental mitigation measures during the reporting period is summarized in Appendix C. Status of required submissions under the EP during the reporting period is summarised in Table 4.1.

Table 4.1 Status of Required Submission under Environmental Permit

EP Condition	Submission	Submission Date
Condition 3.4 of EP-457/2013/D and Condition 3.4 of FEP-01/457/2013/C	Monthly EM&A Report for August 2021	14 September 2021

5 MONITORING RESULTS

5.1 **Construction Dust Monitoring**

The monitoring results for 24-hour TSP and 1-hour TSP are summarized in Table 5.1 and 5.1.1 Detailed air quality monitoring results and daily extract of
 Table 5.2 respectively.
 meteorological observations are presented in Appendix G.

Table 5.1 Summary of 24-hour TSP Monitoring Result in the Reporting Period

ID	Average (μg/m³)	Range (µg/m³)	Action Level (μg/m³)	Limit Level (µg/m³)
E-A14a	33.6	20.2 – 46.6	197.3	260

Table 5.2

Summary of 1-hour TSP Monitoring Result in the Reporting Period

ID	Average (µg/m ³)	Range (µg/m³)	Action Level (μg/m ³)	Limit Level (µg/m³)
E-A14a	60.4	52.4 - 67.6	302.4	500

- 5.1.2 No Action and Limit Level exceedance was recorded for 24-hour TSP monitoring at the monitoring location in the reporting month.
- No Action and Limit Level exceedance was recorded for 1-hour TSP monitoring at the 5.1.3 monitoring location in the reporting month.
- 5.1.4 The event and action plan is annexed in **Appendix I**.
- 5.1.5 Major dust sources during the monitoring included construction dust and nearby traffic emission.

5.2 **Regular Construction Noise Monitoring**

The monitoring results for noise are summarized in Table 5.3 and the monitoring data is 5.2.1 provided in Appendix H.

Table 5.3 Summary of Construction Noise Monitoring Results in the Reporting Period

ID	Range, dB(A), L _{eq (30 mins)}	Limit Level, dB(A), L _{eq (30 mins)}
E-N12a	63.2 – 71.8	75
E-N21a	61.1 – 64.5	75

- 5.2.2 Two (2) noise-related complaints were received in the reporting month. Based on the investigation results from finalized investigation reports, it was concluded that:
 - i. Proper implementation of noise mitigation measures was implemented by the Contractor at Ma Tau Kok to comply with the requirement of the approved Construction Noise Mitigation Measures Plan such as acoustic sheet barrier on the specific Powered Mechanical Equipment, and Quality PME were used to conduct the construction works.
 - ii. The percussive piling method, pile type and time conducted were complied with the CNP (No.: PP-RE0027-21) at the Stage 2 Underwater Tunnel.
 - iii. Based on the monitoring results on September 2021, all readings were recorded under the criteria stipulated in EIAO-TM.

- 5.2.3 Therefore, two action levels of construction noise were triggered, and the investigation reports were finalized on 5 October 2021.
- 5.2.4 No Limit Level exceedance for noise was recorded at all monitoring stations in the reporting month.
- 5.2.5 The event and action plan is annexed in **Appendix I**.
- 5.2.6 Major noise sources during the monitoring included construction noise from the Project site and nearby traffic noise.

5.3 Waste Management

- 5.3.1 C&D materials and wastes sorting were carried out on site. Receptacles were available for C&D wastes and general refuse collection.
- 5.3.2 As advised by the Contractor, total 3,880 m³ of inert C&D material were generated and 382 m³ disposed of as public fill, 3,498 m³ of inert C&D was reused in the Contract and no other projects respectively in the reporting month. 148,830 kg general refuse was generated and sent to NENT Landfill in the reporting month. No metal, plastics and paper/cardboard packaging were collected by recycle contractor in the reporting month. No Type 1, Type 2 and Type 3 Marine sediment were disposed at Confined Marine Disposal Facility to the East of Sha Chau. The waste flow table is annexed in **Appendix K**.
- 5.3.3 The Contractor is advised to properly maintain on site C&D materials and wastes collection, sorting and recording system and maximize reuse / recycle of C&D materials and wastes. The Contractor is reminded to properly maintain the site tidiness and dispose of the wastes accumulated on site regularly and properly.
- 5.3.4 The Contractor is reminded that chemical waste containers should be properly treated and stored temporarily in designated chemical waste storage area on site in accordance with the Code of Practise on the Packaging, Labelling and Storage of Chemical Wastes.

5.4 Landscape and Visual

5.4.1 Bi-weekly inspection of the implementation of landscape and visual mitigation measures was conducted on 8 and 22 September 2021. A summary of the site inspection is provided in **Appendix C**. The observations and recommendations made during the site inspections are presented in **Table 6.1**.

6 ENVIRONMENTAL SITE INSPECTION AND AUDIT

- 6.1.1 Site inspections were carried out on a weekly basis to monitor the implementation of proper environmental pollution control and mitigation measures for the Project. A summary of the mitigation measures implementation schedule is provided in **Appendix C**.
- 6.1.2 In the reporting month, 5 site inspections were carried out on 1, 8, 15, 21 and 29 September 2021. Joint inspections with the IEC, ER, the Contractor and ET were conducted on 15 September 2021. No non-compliance was recorded during the site inspection. Details of observations and reminders recorded during the site inspections are presented in **Table 6.1** and **Table 6.2** respectively.

Parameters	Date	Observations and Recommendations	Follow-up				
Air Quality	Nil	Nil	Nil				
Noise	8 Sep 2021	• The Contractor was reminded to apply noise barrier for the PMEs at Ma Tau Kok properly.	The item was rectified by the Contractor on 15 Sep 2021.				
	1 Sep 2021	• The plug of the drip tray for the generator was missing on the Marine Platform of Stage 2 of UWT. The contractor was reminded to apply a plug on the drip tray.	The item was rectified by the Contractor on 8 Sep 2021.				
Water Quality	8 Sep 2021	 Gap of silt curtain was observed at Ma Tau Kok. 	The item was rectified by the Contractor on 15 Sep 2021.				
	29 Sep 2021	• Floating refuse was observed at MTK site. The Contractor should maintain the cleanliness of embayed marine water.	The item was rectified by the Contractor on 6 Oct 2021.				
	29 Sep 2021	 Drip tray should be provided for chemicals on the Marine Platform. 	The item was rectified by the Contractor on 6 Oct 2021.				
Waste/ Chemical Management	Nil	Nil	Nil				
Landscape & Visual	Nil	Nil	Nil				
Permits/ Licenses	Nil	Nil	Nil				

Table 6.1 Observations and Recommendations of Site Audit

Table 6.2 Reminders and Recommendations of Site Audit

Parameters	Date	Reminder and Recommendations	Follow-up
Air Quality	Nil	Nil	Nil
Noise	Nil	Nil	Nil
	15 Sep 2021	Reminder: • Bunding at site boundary was reminded to prevent any material dropping to the marine at MTK.	The item was rectified by the Contractor on 21 Sep 2021.
	21 Sep 2021	 <u>Reminder:</u> The Contractor was reminded to clean the mud near the entrance at MTK site. 	The item was rectified by the Contractor on 29 Sep 2021.
Water Quality	21 Sep 2021	 <u>Reminder:</u> The Contractor was reminded to provide precautionary measure to prevent any material dropping to the marine at the marine platform. 	The item was rectified by the Contractor on 29 Sep 2021.
	29 Sep 2021	 <u>Reminder:</u> The Contractor was reminded to plug the drip tray at Marine Platform. 	The item was rectified by the Contractor on 6 Oct 2021.
Waste/ Chemical Management	15 Sep 2021	 <u>Reminder:</u> Precaution measure was reminded for the breaker's head to prevent oil leakage. 	The item was rectified by the Contractor on 21 Sep 2021.
Landscape & Visual	Nil	Nil	Nil
Permits/ Licenses	29 Sep 2021	Reminder: • The Contractor was reminded to provide a NRMM label with suitable size (200mm (W) x 130mm (H)) on the excavator at MTK site.	The item was rectified by the Contractor on 6 Oct 2021.

- 6.1.3 All follow-up actions requested by Contractor's ET during the site inspection were undertaken as reported by the Contractor and confirmed in the following weekly site inspection conducted during the reporting period.
- 6.1.4 No follow-up action requested by Contractor ET's during the site inspection on 15 and 21 September 2021 in the reporting month.

7 ENVIRONMENTAL NON-CONFORMANCE

7.1 Summary of Monitoring Exceedances

- 7.1.1 All 24-hour TSP result was below the Action and Limit Levels at all monitoring locations in the reporting month.
- 7.1.2 All 1-hour TSP result was below the Action and Limit Levels at all monitoring locations in the reporting month
- 7.1.3 Two (2) noise-related complaints were received in the reporting month. Therefore, two action levels of construction noise were triggered, and the investigation reports were finalized on 5 October 2021.
- 7.1.4 No Limit Level exceedance for noise was recorded at all monitoring stations in the reporting month.

7.2 Summary of Environmental Non-Compliance

7.2.1 No environmental non-compliance was recorded in the reporting month.

7.3 Summary of Environmental Complaints

7.3.1 Three (3) environmental related complaints were received in the reporting month as follows:.

Date received	Complaint No.	Parameter	Status
18 September 2021 (Referred by the Gammon Construction Limited on 20 September 2021)	EC-041-CKRKTW20210918_01_C084	Noise, Air (Dust) and Air (Odor)	Closed
17&18 September 2021 (Referred by Gammon Construction Limited on 21 September 2021)	EC-042- KRKTW20210917_01_C083	Noise	Closed
29 September 2021 (Referred by Gammon Construction Limited on 5 October 2021)	EC-043-CKRKTW20210614_01_C085 (EPD ref.: K10/RE/00023313-21)	Water	Under investigation and will be provided in subsequent Monthly EM&A Report

7.4 Summary of Environmental Summon and Successful Prosecutions

7.4.1 No environmental related prosecution or notification of summons was received in the reporting month. Cumulative statistics on notification of summons and successful prosecutions is provided in **Appendix J**.

8 FUTURE KEY ISSUES

8.1 Construction Programme for the Next Three Months

8.1.1 The major construction works between October and December 2021 are provided in **Table 8.1**.

Table 8.1 Construction Activities in the coming three months

Locations	Site Activities
Kai Tak	 Wall and roof slab construction at cut & cover and underpass; Backfilling works and ELS removal at underpass and depressed road; Dismantle of working platform;
	 Drainage construction at cut & cover; Waterproof works at depressed road.
Ma Tau Kok	 TTM implementation; Pre-grouting works for pipe piling works of MTK C&C Tunnel Pipe piling works for cut and cover tunnel;
Kowloon Bay	 Seawall Reinstatement at Stage 1 UWT; Construction of remaining bulkhead wall at Stage 1 UWT; Stage 1 Marine Platform Removal for Stage 2 UWT; Pipe pile and sheet pile removal at Stage 1 UWT; Piling Works at Stage 2 UWT; Marine King Post and Access Platform Construction; Temporary Reclamation & Wall Tie Installation at Stage 2 UWT

8.2 Key Issues for the Coming Month

8.2.1 Potential environmental impacts arising from the above construction activities are mainly associated with construction dust, construction noise, and waste management.

8.3 Monitoring Schedule for the Coming Month

8.3.1 The tentative schedule for environmental monitoring in October 2021 is provided in **Appendix F**.

9 CONCLUSIONS AND RECOMMENDATIONS

9.1 Conclusions

- 9.1.1 1-hour TSP, 24-hour TSP and noise monitoring were carried out in the reporting month.
- 9.1.2 All 24-hour TSP monitoring results complied with the Action / Limit Level at in the reporting month.
- 9.1.3 All 1-hour TSP result was below the Action and Limit Levels at all monitoring locations in the reporting month.
- 9.1.4 Two (2) noise-related complaints were received in the reporting month. Therefore, two action levels of construction noise were triggered, and the investigation reports were finalized on 5 October 2021.
- 9.1.5 No Limit Level exceedance for noise was recorded at all monitoring stations in the reporting month.
- 9.1.6 5 nos. of environmental site inspections were carried out in September 2021. Recommendations on remedial actions were given by ET and IEC to the Contractor for the deficiencies identified during the site audit.
- 9.1.7 Three (3) environmental related complaints were received in the reporting month as follows:

Date received	Complaint No.	Parameter	Status
18 September 2021 (Referred by the Gammon Construction Limited on 20 September 2021)	EC-041-CKRKTW20210918_01_C084	Noise, Air (Dust) and Air (Odor)	Closed
17&18 September 2021 (Referred by Gammon Construction Limited on 21 September 2021)	EC-042- KRKTW20210917_01_C083	Noise	Closed
29 September 2021 (Referred by Gammon Construction Limited on 5 October 2021)	EC-043-CKRKTW20210614_01_C085 (EPD ref.: K10/RE/00023313-21)	Water	Under investigation and will be provided in subsequent Monthly EM&A Report

9.1.8 No notification of summons and successful prosecution were received in the reporting month.

9.2 Recommendations

9.2.1 According to the environmental site inspections performed in the reporting month, the following recommendations were provided: -

Air Quality Impact

• No specific observation was identified in the reporting month.

Construction Noise Impact

• The Contractor was reminded to erect the noise barrier properly on the PMEs for noise screening.

Water Quality Impact

- The contractor was reminded to apply a plug on the drip tray at Marine Platform.
- The contractor was advised to maintain the silt curtain properly.

- The contractor was reminded to provide bunding at site boundary.
- The Contractor was reminded to clean the mud near the entrance at Ma Tau Kok site.
- The Contractor was reminded to maintain the cleanliness of embayed marine water at Ma Tau Kok site.

Chemical and Waste Management

- The contractor was advised to provide precaution measure for breaker's head to prevent oil leakage
- The contractor was advised to drip tray for chemical containers

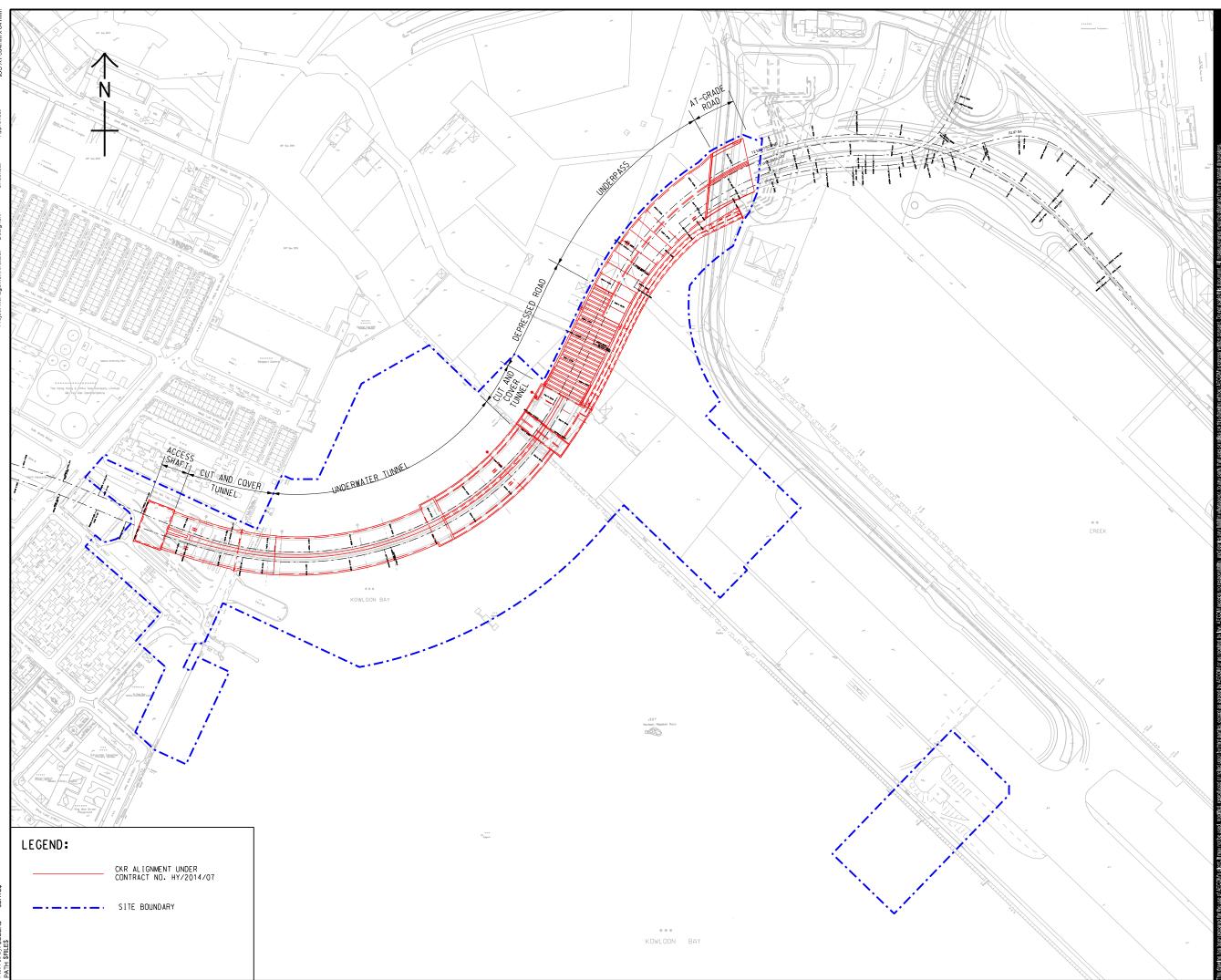
Landscape & Visual Impact

• No specific observation was identified in the reporting month.

Permits/licenses

• The Contractor was reminded to provide a NRMM label with suitable size.

FIGURES



TE\$.YO Plot File by: •^TH \$FILE



PROJECT

CONTRACT NO. HY/2014/07 CENTRAL KOWLOON ROUTE -KAI TAK WEST

CLIENT


GAMMON CONSTRUCTION LIMITED

CONSULTANT

AECOM Asia Company Ltd. www.aecom.com

SUB-CONSULTANTS 分判:1利前期公司

ISSUE/REVISION



STATUS

SCALE

DIMEN\$ION UNIT ह√≢⊈ METRES

A31:4000

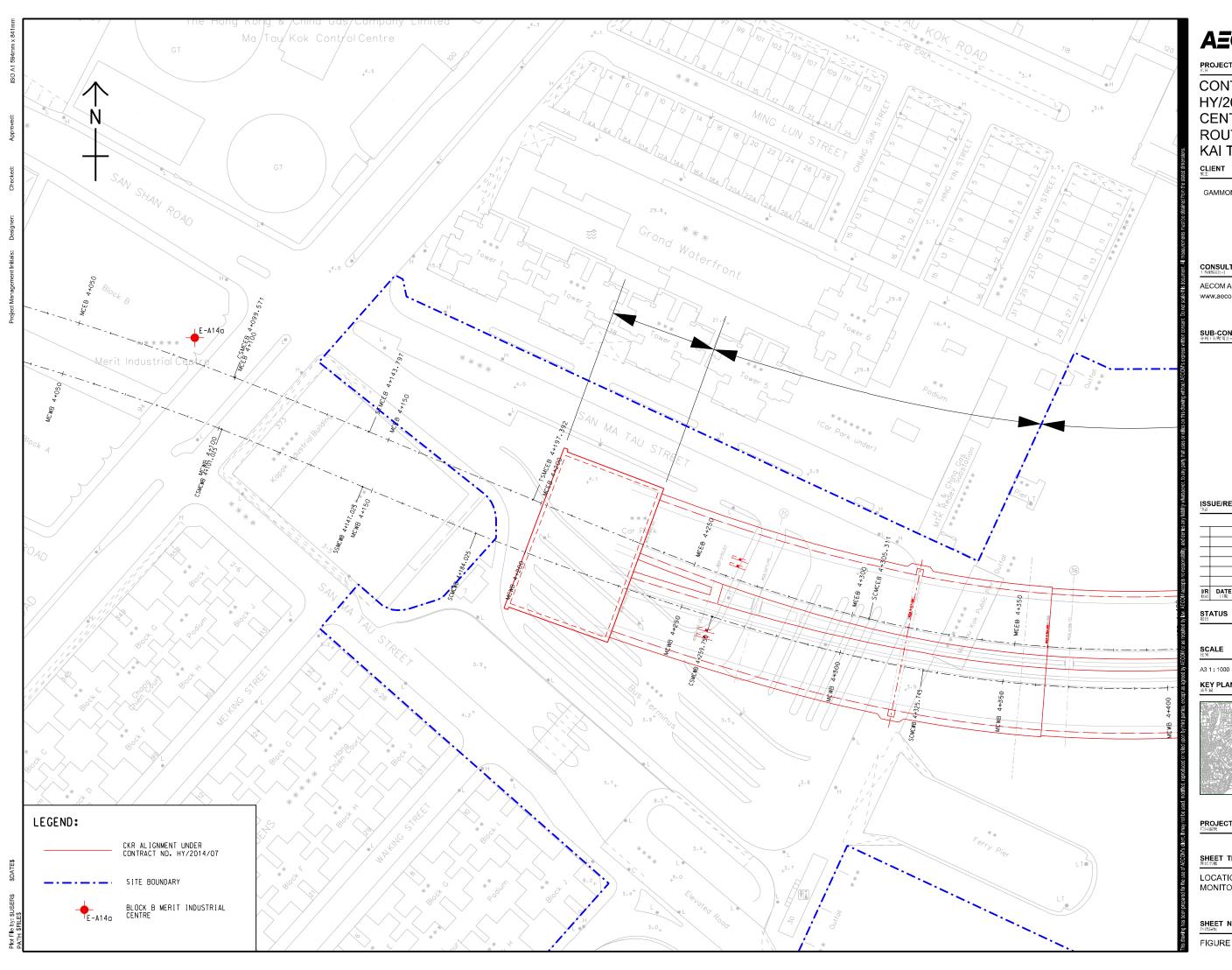


SHEET TITLE 国际名稱

SITE LAYOUT PLAN

SHEET NUMBER

FIGURE 1.1





PROJECT

CONTRACT NO. HY/2014/07 CENTRAL KOWLOON ROUTE -KAI TAK WEST

CLIENT


GAMMON CONSTRUCTION LIMITED

CONSULTANT

AECOM Asia Company Ltd. www.aecom.com

SUB-CONSULTANTS 分别门程前期公司

ISSUE/REVISION



STATUS

DIMEN\$ION UNIT ह√≢⊈ METRES

PROJECT NO.

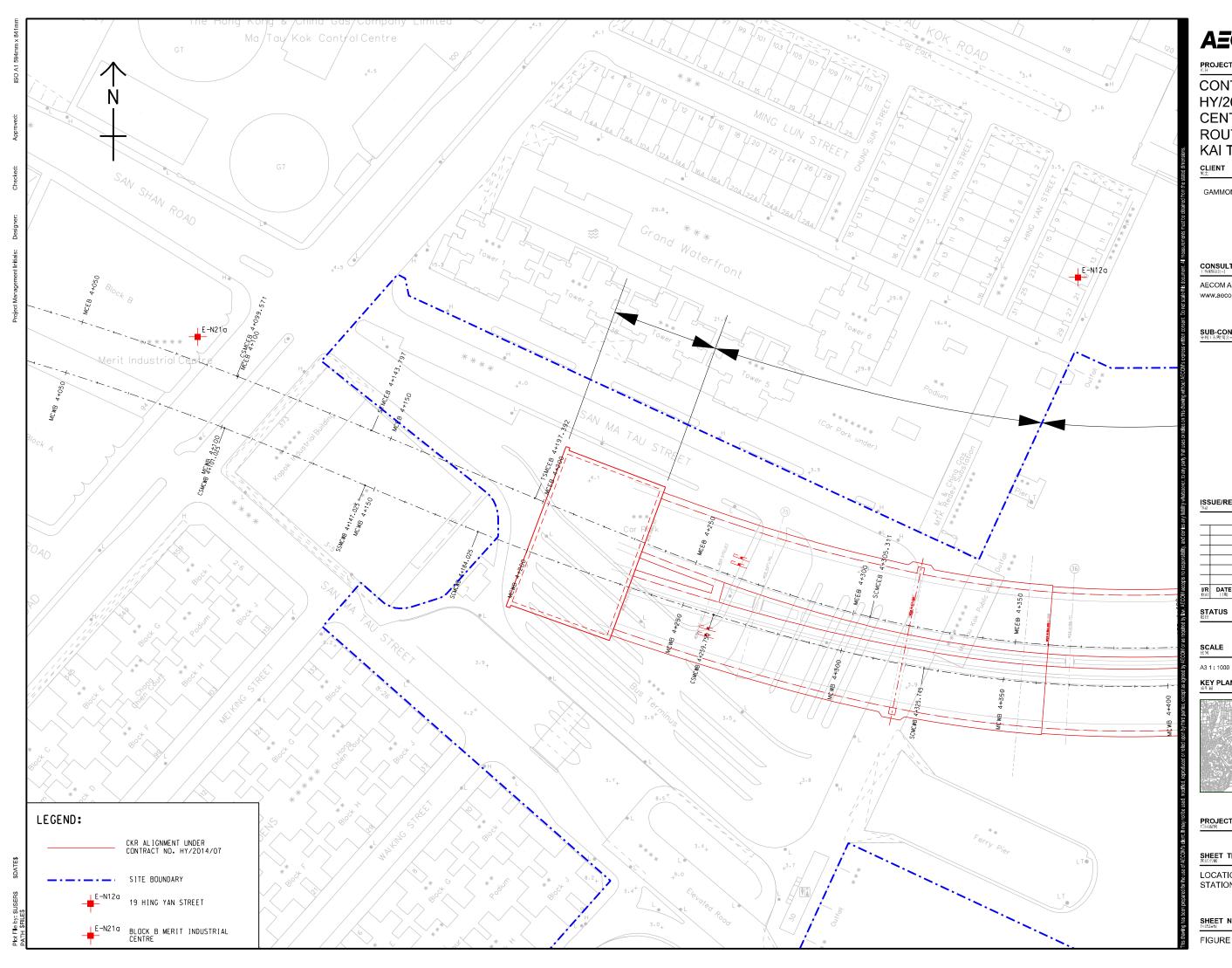
AGREEMENT NO.

SHEET TITLE 医紅名稱

LOCATION OF AIR QUALITY MONITORING STATION

SHEET NUMBER

FIGURE 3.1





PROJECT

CONTRACT NO. HY/2014/07 CENTRAL KOWLOON ROUTE -KAI TAK WEST

CLIENT


GAMMON CONSTRUCTION LIMITED

CONSULTANT

AECOM Asia Company Ltd. www.aecom.com

SUB-CONSULTANTS 分判二程隙周公司

ISSUE/REVISION



STATUS

SCALE

DIMEN\$ION UNIT ह√≢⊈ METRES

PROJECT NO.

AGREEMENT NO.

SHEET TITLE 国紅名稱

LOCATION OF NOISE MONITORING STATION

SHEET NUMBER

FIGURE 3.2

APPENDIX A

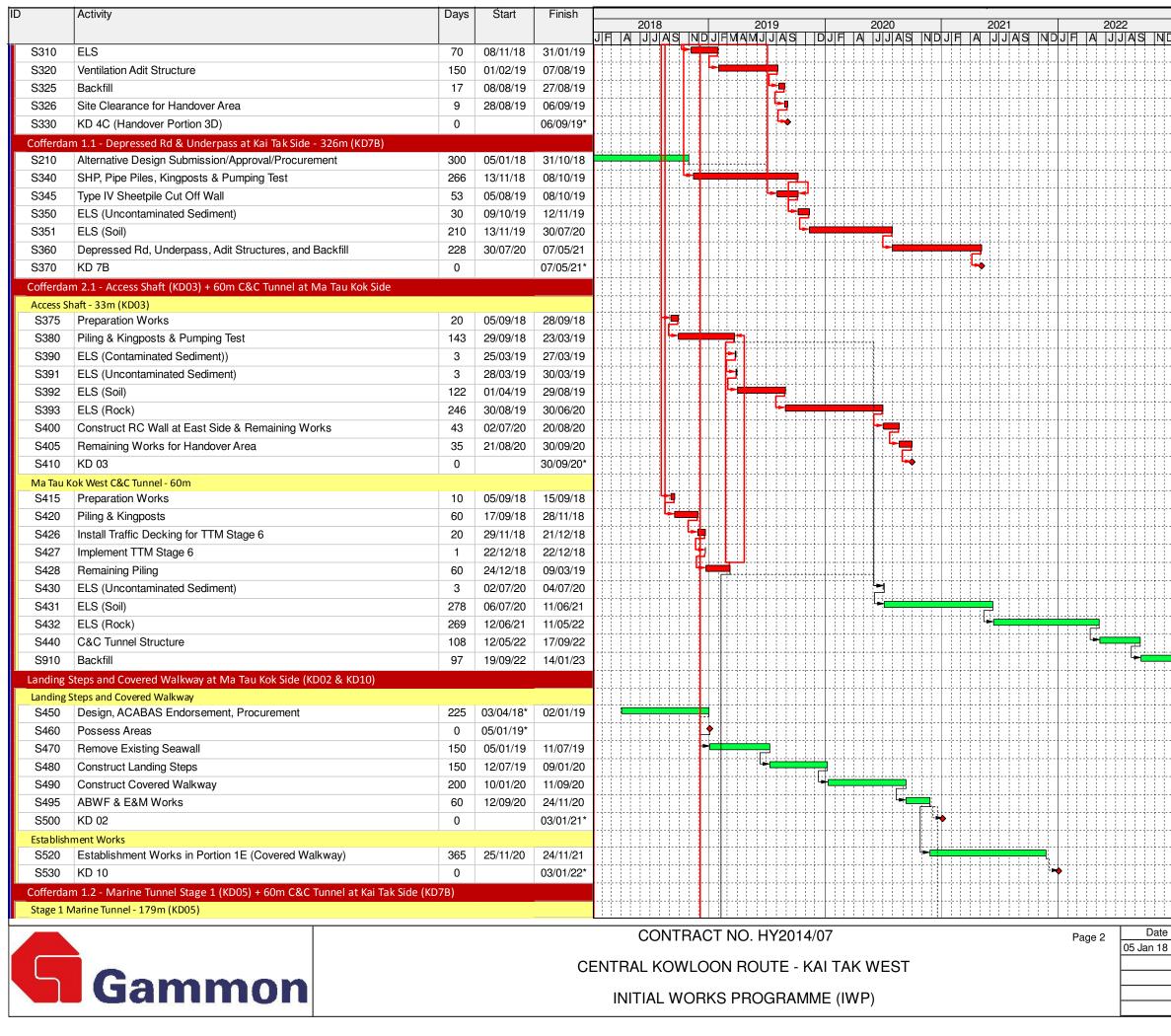
Construction Programme

D	Activity	Days	Start	Finish									1									
					JE AJ	018 JIJIAISI INDIJIFIMIA	2019 MJJJAS		2020	AISI IND	JJIF	2021 A JJJ	I AISE INIC	20 20 JIFI A	22 JASINI		2023		DJIF	2024 A JJAS		2025 TMIAI IJ
Kai Tak V	Vest Initial Works Programme																	1- 1				
	side and Marine Side Geotechnical Investigation (KD4A)																					
	Method Statement & Approval	32	05/01/18	10/02/18				+	+			*									-+	
S100	Kai Tak Side Geotechnical Investigation & Report	93	12/02/18	09/06/18	-																	
S103	Notice to Mariner, Sediment Proposal, Preparation Works, etc	45	05/01/18	01/03/18																		
S105	Marine Geotechnical Investigation & Report	90	02/03/18	22/06/18																		
S108	TTM Preparation & Approval and Preparation Works	62	05/01/18	21/03/18																		
S110	Ma Tau Kok Side Geotechnical Investigation & Report	81	22/03/18	03/07/18		· · · · · · · · · · · · · · · · · · ·			++-			÷	+								-+	
S120	KD 4A	0		03/07/18*		•		·····	1								1					
Demolit	ion of Landside Structures of KCFP and Carpark Reprovisioning (KD01)							· · · · · · · · · · · · · · · · · · ·	· · · · · · · · · · · · · · · · · · ·			· · · · · · · · · · · · · · · · · · ·			· · · · · · · · · · · · · · · · · · ·							
S123	Possess Portion 1B	0		03/04/18*																		
S125	Preparation & Approval of Ramp & Carpark Buildings	24	05/01/18	01/02/18																		
S126	Portion 1B Building Survey Report & Approval	40	02/02/18	23/03/18		- + + - + - + - + - + - + - + -		******	++-			·	+	-+							-+	
S127	Preparation & Approval of TTA Schemes	96	05/01/18	05/05/18				·····				······································										
S128	Preparation & Approval of Temp Work Design	66	05/01/18	26/03/18		- 4 6 - 3 6 - 3 4 7 7 6 7 -																
S129	Asbestos Inspection and Submit Report to EPD	96	31/01/18*	01/06/18																		
S130	Site Hoarding and Remove Existing Furniture	26	05/04/18	05/05/18							-											
S132	Public Interchange Modification Works (TTM Stage 1-4)	58	07/05/18	16/07/18																		
S135	Protection Work and Demolish Carpark Building	30	02/06/18	09/07/18	······			····														
S136	Protection Work and Demolish Carpark Ramp Structure	60	07/05/18	18/07/18											· · · · · · · · · · · · · · · · · · ·							
S150	Roadwork to Provide New Parking Facilities in Portion 1B	40	19/07/18	03/09/18					+				* 4 1		+							
S155	Implement TTM Stage 5	1	04/09/18	04/09/18		2																
S160	KD 01	0		04/09/18*		•																
Trees Fe	lling and Protection in Portion 1B (San Ma Tau St) (KD12)								+			·····										
S165	Trees Proposal & Preparation Works	90	05/01/18	27/04/18											· · · · · · · · · · · · · · · · · · ·							
S170	Tree Felling, T483-T485, T532-T533	24	28/04/18	28/05/18	-9				+				* * +									
S180	Tree Protection, T486	12	29/05/18	11/06/18	►																	
S190	KD 12	0		04/09/18*		•																
Vertical	Wall in Portion 3B CH 4759-CH 5085 (KD7A)																					
S195	Submission & Approval and Preparation Works	85	05/01/18	21/04/18																		
S200	Pipe Piles along North Wall	186	23/04/18	03/12/18																		
S222	Type IV Sheetpile	68	16/10/18	07/01/19																		
S225	Demobilisation	12	08/01/19	21/01/19		- 9																
S226	Fencing and Site Clearance for Handover Area	30	22/01/19	28/02/19																		
S230	KD 7A (Handover Portion 3B)	0		31/12/18*																		
Dumpin	g Permit, Barging Point, Structural Assessment of Marine Side KCFP (KD4	В)																				
S235	Submission and Approval of Sampling Plan	32	05/01/18		P																	
S240	Field Sampling and Testing	164	12/02/18	03/09/18																		ļ
S250	Preparation and Approval for Sediment Quality Report	50	04/09/18	03/11/18																		
S260	Application for Dumping Permit	50	05/11/18	04/01/19																		
S265	Submission & Approval and Preparation Works	46	05/01/18	02/03/18																		
S270	Carry Out Structural assessment of KCFP (Marine Portion)	250	03/03/18	04/01/19																		
S275	Design & Procurement	120	05/01/18	04/06/18																		
S280	Construct Barging Point	204	02/05/18						ļ													
S290	KD 4B	0		04/01/19*																		
	on Adit at Eastern Interface CH 5020-5082 (KD4C)																					
S295	Submission & Approval and Preparation Works	90	05/01/18	27/04/18		<u></u>																
S300	Piling & Pumping Test	159	28/04/18	07/11/18																		
	1																<u> </u>					<u> </u>
					C	CONTRACT NC). HY201	4/07						Page 1	Date 05 Jan 18			Revision		Checked		pproved
				<u>^</u>		. KOWLOON R		καιταμ		т										+		
5	Gammon			U					VVLO	, 1												
					ΙΝΙΤΙ	AL WORKS PE			D)													

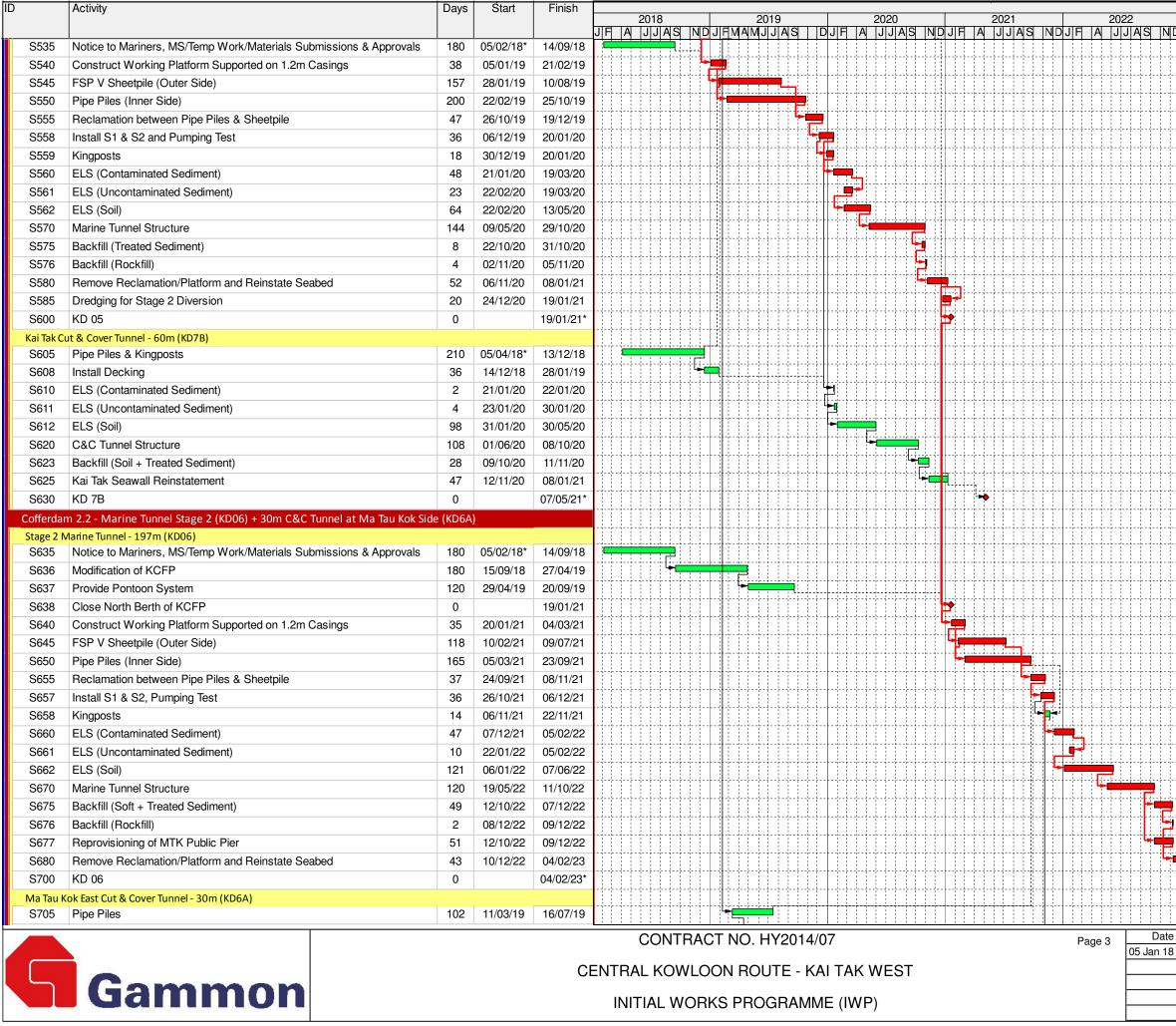


INITIAL WORKS PROGRAMME (IWP)

Date
05 Jan 18



			2023 7 A J J A S N D J F A											_						0005											
7	J	F	-	A		20 T	23	3	0		N		J	F		A	2024						N	D		F	2025 FMA JJJ				J
	J			A		J	J	A	5		IN	יין	J		-	A		J	J	A	0	-	IN	Ч	J	ſ	V	14		J	J
																												; 			
						¦										L					L			L							4
					 	¦ 																						¦			
	+			I												L					L			l 				+ !			
	+																														
	+																											<u> </u>			
						¦																						+ !			
																												¦			
						¦																						¦			
					1	1																									
					1	[
	+					 																									
						¦																						¦			
						¦																									
			¦			¦		¦ 													¦ 							¦			
																												¦			
_																															
						[
																												+ 			
	+																							 							
	+																														
						¦																									
								¦																				¦			
																												¦			
			¦		¦	¦		¦																				¦			
_	٦.			5																								¦			
	[1																											
	†			1																								÷			
	†												+															+ !			
																												<u></u>			
						¦																						¦			
						¦																						¦			
	 			ļ.,	 	¦ 																						¦			
	ļ			ļ.,	 																ļ							ļ			
_						-				-					_					_											
	1			ſ		[[[]								[]		[!			
	†		+																				+					+ !		+	
	L		: T		:	:							I				<u></u>														
				N	2			Re	۶V	ISI	JU						Checked							Approved							
			1''	VI	-												+							┝							
			\vdash																					\vdash							
			\vdash																					\vdash							
			ſ																					ſ							
-	_	_	-	_	_		_		_	_		_	_	_	_		_		_	_			_	-	_	_		_	_	_	_



																														_	
		_	-			20	23	3 A								•	2	20	24	I A	~		N	_			2 M	02	25		
J	J	F		A		J	J	A	5		N	D	J	F		A		J	J	A	S		Ν	D	J	F	M	A		J	J
									• • •																						
														L																<u> </u>	
				¦																										 !	
									-																						
																														÷	
							-																								
							-																								
				 																										¦	
																														¦	
						L																								¦	
																														¦	
																														¦	
																														¦	
																														+ 	
			+																								-				
			+ 																												
														L 																	
								•																							
						[
										-		_																			
																														¦	
																														¦	1
						 																								¦ 	
								I																						¦ +	
				 																										¦	
				ļ																										¦	
																														¦	
-	[¦	
																														¦	
				1	:	:		Re	21			<u> </u>		:				~	<u>۱</u>	ec		4		<u> </u>		٨٣	pr	~			
			lıv	VF	2			116	51	310	511								/110	50	ne.	u		╞		ημ	γµι	5	6	<u>ر</u>	_
					_		_		_					_			_		_			_		E		_			_	_	
	_	_													_									Ĺ				_			
																_								┞							
																								1							

D	Activity	Days	Start	Finish																									—	
-						2018	3 A S N D		2019			202	20 11 A S			20	21			2022			2023	3		2	024		202	5
S706	Kingposts	16	16/05/19	03/06/19	JFA	JJ					JF	AJ	JAS		JF	A J	JAS		JF	1 JJA				AJ	NUJF		JJAS		FINA	JJ
	ELS (Contaminated Sediment)	2	07/12/21	08/12/21														-					<u></u>						- - <i>-</i>	
S711	ELS (Uncontaminated Sediment)	2	09/12/21	10/12/21												L . J L . J				·										
	ELS (Soil)	139	11/12/21	06/06/22																										
	ELS (Rock)	8	07/06/22	15/06/22							+									-			1-1-1-			1				
S720	C&C Tunnel Structure	72	16/06/22	08/09/22																-				++-+						
S722	Backfill	49	09/09/22	08/11/22																										
S725	Ma Tau Kok Seawall Reinstatement	53	29/11/22	04/02/23																		┛								
S730	KD 6A	0		06/05/23*																			*							
U Trough	Structures and At-Grade Road Area (KD07)																						111							
	Repossess Portion 3D	0	05/10/21*				⊱							+++				• •						++-+				+	/	-+
S745	Sheetpile & Pumping Test	68	05/10/21	23/12/21							+						-											+		
S750	ELS (Soil)	143	24/12/21	23/06/22																										
S760	Construct Trough Structure	120	24/06/22	15/11/22																										
S770	Backfill & Remove Sheetpile	120	03/09/22	31/01/23																										
S775	Roadwork for At-Grade Road	77	01/02/23					+			+												; ; ; ; ; ; ; ; ; ; ; ; ; ; ; ; ; ; ;	+				†	/	-+
S780	KD 07	0		06/05/23*				+		*										·			•	+				+		
Kowloon	City Ferry Pier Public Transport Interchange Reinstatement (KD09)																													
	All works Completed at Ma Tau Kok Side	0		06/05/23																		ļ	*							
S800	Remove Decking, Roads and Drains (TTM Stages 7-10)	344	08/05/23	04/07/24																		T I		·	·					
S810	KD 09	0		05/07/24*							+													†						
	tion and Protection of Trees (KD13)									*	+			+					+	·				+				+		
S820	Trees Survey, Proposal, and Approval	90	05/01/18	27/04/18																										
S830	Implement measures for Trees Protection/Preservation	365	28/04/18	22/07/19*	-				·····											·				· • - • •		·····				
S840	KD 13	0		05/07/24*																							*			
All Rema	ining Works and Roadwork for Opening to the Public (KD08)										+								<u> </u> ⊱- <u></u> +⊱					+				 		-+
	All works Completed at both Kai Tak & Ma Tau Kok Sides	0		04/07/24															+	·				+			*	+		
S860	Reinstate Affected Road Areas & Traffic Diversions	120	05/07/24	25/11/24																						1	-			
S870	Reinstate Affected Areas	30	26/11/24	02/01/25																								-		
S880	KD 08	0		02/01/25*																								L		
Establish	ment Works (KD11)													+									1	+					·	
S890	Establishment Works (Except in Portion 1E) Period	365	06/07/24	05/07/25																				+			-	+ ; ; ;		÷
S900	KD 11	0		05/07/25*												L														•
5	Gammon			CE		AL K		ON F	ROUTE	E - KA	I TAI		EST						Pag	e 4	Date Jan 18	IW		Revisio	on		Checked		Approv	<u>э</u> d
									nour			v i)																		

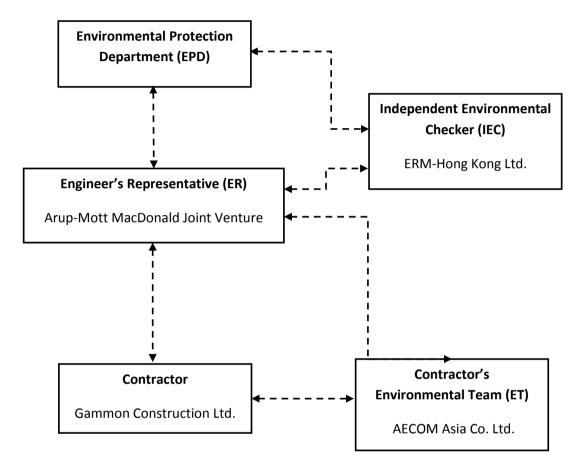


le 4	Date
,	05 Jan 18

APPENDIX B

Project Organization Structure

Appendix B Project Organization Structure



APPENDIX C

Implementation Schedule of Environmental Mitigation Measures

EIA Ref.	EM&A Log Ref	Recommended Mitigation Measures	Objectives of the Recommended Measures & Main Concern to Address	Who to implement the measures?	Location of the measure	When to implement the measures?	Implementation Status
,	(Constructi	, , , , , , , , , , , , , , , , , , , ,				[1
S4.3.10	D1	The contractor shall follow the procedures and requirements given in the Air Pollution Control (Construction Dust) Regulation	Minimize dust impact at the nearby sensitive receivers	Contractor	All construction sites	Construction stage	V
S4.3.10	D2	• Mitigation measures in form of regular watering under a good site practice should be adopted. Watering once per hour on exposed worksites and haul road should be conducted to achieve dust removal efficiencies of 91.7%. While the above watering frequencies are to be followed, the extent of watering may vary depending on actual site conditions but should be sufficient to maintain an equivalent intensity of no less than 1.3 L/m ² to achieve the dust removal efficiency.	Minimize dust impact at the nearby sensitive receivers	Contractor	All construction sites	Construction stage	V
S4.3.10	D3	 Proper watering of exposed spoil should be undertaken throughout the construction phase: Any excavated or stockpile of dusty material should be covered entirely by impervious sheeting or sprayed with water to maintain the entire surface wet and then removed or backfilled or reinstated where practicable within 24 hours of the excavation or unloading; 	Minimize dust impact at the nearby sensitive receivers	Contractor	All construction sites	Construction stage	V V
		 Any dusty materials remaining after a stockpile is removed should be wetted with water and cleared from the surface of roads; A stockpile of dusty material should not be extend beyond the pedestrian barriers, 					V V
		 fencing or traffic cones. The load of dusty materials on a vehicle leaving a construction site should be covered entirely by impervious sheeting to ensure that the dusty materials do not leak from the untrial of the state of the state					V
		 vehicle; Where practicable, vehicle washing facilities with high pressure water jet should be provided at every discernible or designated vehicle exit point. The area where vehicle washing takes place and the road section between the washing facilities and the exit point should be paved with concrete, bituminous materials or hardcores; 					V
		 When there are open excavation and reinstatement works, hoarding of not less than 2.4m high should be provided and properly maintained as far as practicable along the site boundary with provision for public crossing; Good site practice shall also be adopted by the Contractor to ensure the conditions of the hoardings are properly maintained throughout the construction period; 					V

Appendix C – Environmental Mitigation Implementation Schedule

EIA Ref.	EM&A Log Ref	Recommended Mitigation Measures	Objectives of the Recommended Measures & Main Concern to Address	Who to implement the measures?	Location of the measure	When to implement the measures?	Implementation Status
		• The portion of any road leading only to construction site that is within 30m of a vehicle entrance or exit should be kept clear of dusty materials;					V
		 Surfaces where any pneumatic or power-driven drilling, cutting, polishing or other mechanical breaking operation takes place should be sprayed with water or a dust suppression chemical continuously; 					V
		 Any area that involves demolition activities should be sprayed with water or a dust suppression chemical immediately prior to, during and immediately after the activities so as to maintain the entire surface wet; 					V
		 Where a scaffolding is erected around the perimeter of a building under construction, effective dust screens, sheeting or netting should be provided to enclose the scaffolding from the ground floor level of the building, or a canopy should be provided from the first floor level up to the highest level of the scaffolding; 					V
		 Any skip hoist for material transport should be totally enclosed by impervious sheeting; 					V
		 Any skip hols for material transport should be totally enclosed by impervious sheeting, Every stock of more than 20 bags of cement or dry pulverised fuel ash (PFA) should 					V
		be covered entirely by impervious sheeting or placed in an area sheltered on the top and the 3 sides;					
		 Cement or dry PFA delivered in bulk should be stored in a closed silo fitted with an audible high level alarm which is interlocked with the material filling line and no overfilling is allowed; 					V
		• Loading, unloading, transfer, handling or storage of bulk cement or dry PFA should be carried out in a totally enclosed system or facility, and any vent or exhaust should be fitted with an effective fabric filter or equivalent air pollution control system; and					V
		• Exposed earth should be properly treated by compaction, turfing, hydroseeding, vegetation planting or sealing with latex, vinyl, bitumen, shotcrete or other suitable surface stabiliser within six months after the last construction activity on the construction site or part of the construction site where the exposed earth lies.					V
S4.3.10	D5	Implement regular dust monitoring under EM&A programme during the construction stage.	Monitoring of dust impact	Contractor	Selected representative dust monitoring station	Construction stage	V
Constructio	on Noise (Airb	orne)					1
S5.4.1	N1	Implement the following good site practices:	Control construction	Contractor	All	Construction	
		• only well-maintained plant should be operated on-site and plant should be serviced	airborne noise		construction	stage	V

EIA Ref.	EM&A Log Ref	Recommended Mitigation Measures	Objectives of the Recommended Measures & Main Concern to Address	Who to implement the measures?	Location of the measure	When to implement the measures?	Implementation Status
		 regularly during the construction programme; machines and plant (such as trucks, cranes) that may be in intermittent use should be shut down between work periods or should be throttled down to a minimum; 			sites		v
		 plant known to emit noise strongly in one direction, where possible, be orientated so that the noise is directed away from nearby NSRs; 					V
		 silencers or mufflers on construction equipment should be properly fitted and maintained during the construction works; 					V
		• mobile plant should be sited as far away from NSRs as possible and practicable;					V
		 material stockpiles, mobile container site office and other structures should be effectively utilised, where practicable, to screen noise from on-site construction activities. 					V
S5.4.1	N2	Install temporary hoarding located on the site boundaries between noisy construction activities and NSRs. The conditions of the hoardings shall be properly maintained throughout the construction period.	Reducetheconstructionnoiselevelsatlow-levelzoneofNSRsthroughpartialscreening.	Contractor	All construction sites	Construction stage	V
S5.4.1	N3	Install movable noise barriers (typical design is wooden framed barrier with a small- cantilevered on a skid footing with 25mm thick internal sound absorptive lining), acoustic mat or full enclosure, screen the noisy plants including air compressors, generators and handheld breakers etc	Screen the noisy plant items to be used at all construction sites	Contractor	All construction sites where practicable	Construction stage	@
S5.4.1	N4	Use "Quiet plants"	Reduce the noise levels of plant items	Contractor	All construction sites where practicable	Construction stage	V
S5.4.1	N5	Loading/unloading activities should be carried out inside the full enclosure of mucking out points	Reduce the noise levels of loading/unloading activities	Contractor	Mucking out locations	Construction stage	V
S5.4.1	N6	Sequencing operation of construction plants where practicable.	Operate sequentially within the same work site to reduce the	Contractor	All construction sites where practicable	Construction stage	V

EIA Ref.	EM&A	Recommended Mitigation Measures	Objectives of the	Who to	Location of the	When to	Implementation
	Log Ref		Recommended	implement the	measure	implement the	Status
			Measures & Main	measures?		measures?	
			Concern to Address				
			construction				
			airborne noise				
S5.4.1	N7	Implement a noise monitoring under EM&A programme.	Monitor the	Contractor	Selected	Construction	V
			construction		representative	stage	
			noise levels at the		noise		
			selected		monitoring		
			representative		station		
			locations				
\$5.5.2	N8	Install temporary noise barriers along the works area at temporary Kowloon City Ferry Pier	Reduce temporary	Contractor	Kowloon City	Different	V
		Public Transport Interchange	PTI noise		Ferry Pier	construction	
						stages	

EIA Ref. EM&A Log Re		Objectives of the Recommended Measures & Main Concern to Address	Who to implement the measures?	Location of the measure	When to implement the measures?	Implementation Status
Water Quality (Const	ruction Phase)					
S6.9.1.1 W1	 In accordance with the Practice Note for Professional Persons on Construction Site Drainage, Environmental Protection Department, 1994 (ProPECC PN1/94), construction phase mitigation measures shall include the following: Construction Runoff At the start of site establishment (including the barging facilities), perimeter cut-off drains to direct off-site water around the site should be constructed with internal drainage works and erosion and sedimentation control facilities implemented. Channels (both temporary and permanent drainage pipes and culverts), earth bunds or sand bag barriers should be provided on site to direct stormwater to silt removal facilities. The design of the temporary on-site drainage system will be undertaken by the contractor prior to the commencement of construction. The dikes or embankments for flood protection should be implemented around the boundaries of earthwork areas. Temporary ditches should be provided to facilitate the runoff discharge into an appropriate watercourse, through a site/sediment trap. The sediment/silt traps should be incorporated in the permanent drainage channels to enhance deposition rates. The design of efficient silt removal facilities should be based on the guidelines in Appendix A1 of ProPECC PN 1/94, which states that the retention time for silt/sand traps should be 5 minutes under maximum flow conditions. Sizes may vary depending upon the flow rate, but for a flow rate of 0.5 m³/s the basin would be 150 m³. The detailed design of the sand/silt traps shall be undertaken by the contractor prior to the completed, or alternatively, within 14 days of the cessation of earthworks where practicable. Exposed slope surfaces should be covered by tarpaulin or other means. The overall slope of the site should be kept to a minimum to reduce the erosive potential of surface water flows, and all traffic areas and access roads protected by coarse stone ballast. An additional advantage accruing from the use of crushed	quality impact from construction site runoff and general construction activities	Contractor	All construction sites where practicable	Construction stage	v v v v

EIA Ref.	EM&A Log Ref	Recommended Mitigation Measures	Objectives of the Recommended Measures & Main Concern to Address	Who to implement the measures?	Location of the measure	When to implement the measures?	Implementation Status
		 and the reduction of surface sheet flows. All drainage facilities and erosion and sediment control structures should be regularly inspected and maintained to ensure proper and efficient operation at all times and particularly following rainstorms. Deposited silt and grit should be removed regularly and disposed of by spreading evenly over stable, vegetated 					V
		 areas. Measures should be taken to minimize the ingress of site drainage into excavations. If the excavation of trenches in wet periods is necessary, they should be dug and backfilled in short sections wherever practicable. Water pumped out from trenches 					V
		 or foundation excavations should be discharged into storm drains via silt removal facilities. Open stockpiles of construction materials (for example, aggregates, sand and fill material) of more than 50m³ should be covered with tarpaulin or similar fabric during rainstorms. Measures should be taken to prevent the washing away of construction 					V
		 materials, soil, silt or debris into any drainage system. Manholes (including newly constructed ones) should always be adequately covered and temporarily sealed so as to prevent silt, construction materials or debris being washed into the drainage system and storm runoff being directed into foul sewers. 					V
		 Precautions be taken at any time of year when rainstorms are likely, actions to be taken when a rainstorm is imminent or forecasted, and actions to be taken during or after rainstorms are funneling in Appendix A2 of ProPECC PN 1/94. Particular attention should be paid to the control of silty surface runoff during storm events, 					V
		 especially for areas located near steep slopes. All vehicles and plant should be cleaned before leaving a construction site to ensure no earth, mud, debris and the like is deposited by them on roads. An adequately designed and sited wheel washing facilities should be provided at every construction site exit where practicable. Wash-water should have sand and silt settled out and 					V
		 removed at least on a weekly basis to ensure the continued efficiency of the process. The section of access road leading to, and exiting from, the wheel-wash bay to the public road should be paved with sufficient backfall toward the wheel-wash bay to prevent vehicle tracking of soil and silty water to public roads and drains. Oil interceptors should be provided in the drainage system downstream of any 					V

EIA Ref.	EM&A Log Ref	Recommended Mitigation Measures	Objectives of the Recommended Measures & Main Concern to Address	Who to implement the measures?	Location of the measure	When to implement the measures?	Implementation Status
		 oil/fuel pollution sources. The oil interceptors should be emptied and cleaned regularly to prevent the release of oil and grease into the storm water drainage system after accidental spillage. A bypass should be provided for the oil interceptors to prevent flushing during heavy rain. Construction solid waste, debris and rubbish on site should be collected, handled and disposed of properly to avoid water quality impacts. All fuel tanks and storage areas should be provided with locks and sited on sealed areas, within bunds of a capacity equal to 110% of the storage capacity of the largest tank to prevent spilled fuel oils from reaching water sensitive receivers nearby. Adopt best management practices All the earth works involving should be conducted sequentially to limit the amount of construction runoff generated from exposed areas during the wet season (April to prevent to prevent from exposed areas during the wet season (April to prevent to prevent from exposed areas during the wet season (April to prevent to prevent from exposed areas during the wet season (April to prevent between the prevent from exposed areas during the wet season (April to prevent to prevent from exposed areas during the wet season (April to prevent to prevent from exposed areas during the wet season (April to prevent from exposed areas during the wet season (April to prevent from exposed areas during the wet season (April to prevent from exposed areas during the wet season (April to prevent from exposed areas during the wet season (April to prevent from exposed areas during the prevent from exposed areas during the wet season (April to prevent from exposed areas during the prevent from exposed					V V V V
S6.9.1.2	W2	 September) as far as practicable. <u>Tunnelling Works and Underground Works</u> Cut-&-cover tunneling work should be conducted sequentially to limit the amount of construction runoff generated from exposed areas during the wet season (April to September) as far as practicable. Uncontaminated discharge should pass through sedimentation tanks prior to off-site discharge The wastewater with a high concentration of SS should be treated (e.g. by sedimentation tanks with sufficient retention time) before discharge. Oil interceptors would also be required to remove the oil, lubricants and grease from the wastewater. Direct discharge of the bentonite slurry (as a result of D-wall and bored tunneling construction) is not allowed. It should be reconditioned and reused wherever practicable. Temporary storage locations (typically a properly closed warehouse) should be provided on site for any unused bentonite that needs to be transported away after all the related construction activities are completed. The requirements in ProPECC PN 1/94 should be adhered to in the handling and disposal of bentonite slurries. 	water quality impact from tunneling works	Contractor	All tunneling portion	Construction stage	v v v v
S6.9.1.3	W3	 Sewage Effluent Portable chemical toilets and sewage holding tanks are recommended for handling the construction sewage generated by the workforce. A licensed contractor should 		Contractor	All construction sites where practicable	Construction stage	V

EIA Ref.	EM&A Log Ref	Recommended Mitigation Measures	Objectives of the Recommended Measures & Main Concern to Address	Who to implement the measures?	Location of the measure	When to implement the measures?	Implementation Status
		be employed to provide appropriate and adequate portable toilets and be responsible for appropriate disposal and maintenance.	effluent				
S6.9.1.5	W4	Groundwater from Potential Contaminated Area:	To minimize	Contractor	Excavation areas	Construction	
		 No direct discharge of groundwater from contaminated areas should be adopted. 	groundwater		where	stage	V
		• A discharge license under the WPCO through the Regional Office of EPD for	quality impact		contamination is	Ũ	V
		groundwater results indicated that the groundwater to be generated from the			found.		
		excavation discharge should be applied. Prior to the excavation works within these					
		potentially contaminated areas, the groundwater quality should be reviewed during	area				
		the process of discharge license application. The compliance to the Technical					
		Memorandum on Standards for Effluents Discharged into Drainage on Sewerage					
		Systems, Inland and Coastal Waters (TM-DSS) and the existence of prohibited					
		substance should be confirmed. If the review works would be contaminated, the					
		contaminated groundwater should be either properly treated in compliance with the					
		requirements of the TM-DSS or properly recharged into the ground.					
		 If wastewater treatment is deployed, the wastewater treatment unit shall deploy 					V
		suitable treatment process (e.g. oil interceptor / activated carbon) to reduce the					
		pollution level to an acceptable standard and remove any prohibited substances					
		(e.g. TPH) to undetectable range. All treated effluent from wastewater treatment					
		plant shall meet the requirements as stated in TM-DSS and should be discharged					
		into the foul sewers.					
		 If groundwater recharging wells are deployed, recharging wells should be installed 					V
		as appropriate for recharging the contaminated groundwater back into the ground.					
		The recharging wells should be selected at places where the groundwater quality					
		will not be affected by the recharge operation as indicated in the Section 2.3 of TM-					
		DSS. The baseline groundwater quality shall be determined prior to the selection of					
		the recharge wells, and submit a working plan (including the laboratory analytical					
		results showing the quality of groundwater at the proposed recharge location(s) as					
		well as the pollutant levels of groundwater to be recharged) to EPD for agreement.					
		Pollution levels of groundwater to be recharged shall not be higher than pollutant					
		levels of ambient groundwater at the recharge well. Prior to recharge, any prohibited					
		substances such as TPH products should be removed as necessary by installing					
		the petrol interceptor.					

EIA Ref.	EM&A Log Ref	Recommended Mitigation Measures	Objectives of the Recommended Measures & Main Concern to Address	Who to implement the measures?	Location of the measure	When to implement the measures?	Implementation Status
S6.7.2.1	W5	 <u>Temporary Reclamation</u> During temporary reclamation, regular litter / rubbish clearance and avoidance of illegal discharges within the embayed marine water should be undertaken. During temporary reclamation, the perimeter silt curtain should be deployed. 	To minimize water quality impact from temporary reclamation	Contractor	Temporary Reclamation	Construction stage	V @
S6.9.1.6	W6	 <u>Accidental spillage</u> In order to prevent accidental spillage of chemicals, the following is recommended: All the tanks, containers, storage area should be bunded and the locations should be locked as far as possible from the sensitive watercourse and stormwater drains. The Contractor should register as a chemical waste producer if chemical wastes would be generated. Storage of chemical waste arising from the construction activities should be stored with suitable labels and warnings. Disposal of chemical wastes should be conducted in compliance with the requirements as stated in the Waste disposal (Chemical Waste) (General) Regulation. 	accidental spillage	Contractor	All construction sites where practicable	Construction stage	@ V V
\$6.9.2.2	W7	 <u>Dredging Works</u> The following good practice shall apply for the dredging works: Install efficient silt curtains, i.e. at least 75% SS reduction, at the point of seawall dredging to control the dispersion of SS; Implement water quality monitoring to ensure effective control of water pollution and recommend additional mitigation measures required; The decent speed of grabs should be controlled to minimize the seabed impact and to reduce the volume of over-dredging; All vessels should be sized so that adequate clearance is maintained between vessels and the seabed in all tide conditions, to ensure that undue turbidity is not generated by turbulence from vessel movement or propeller wash; The dredging rates by closed grab dredgers for temporary marine channel outside pipepile wall shall be less than 1,500 m³/day and 125 m³/hour (without concurrent dredging with T2 in dry season only) or 750 m³/day and 62.5 m³/hour for other conditions respectively. Dredging works shall be only for the provision marine channel. No dredging work is 		Contractor	Kai Tak Barging Point during dredging works	Dredging period	N/A N/A N/A N/A N/A

EIA Ref.	EM&A Log Ref	Recommended Mitigation Measures	Objectives of the Recommended Measures & Main Concern to Address	Who to implement the measures?	Location of the measure	When to implement the measures?	Implementation Status
		 The workfront of temporary reclamation shall be surrounded by cofferdams and the associated excavation and backfilling works for temporary reclamation shall have no contact with seawater. 					N/A
\$6.9.2.2	W8	 In all other scenario, the dredging rate shall be less than 750m³/day Dredging works shall be only for the provision marine channel. No dredging work is required for temporary reclamation. The workfront of temporary reclamation shall be surrounded by cofferdams and the associated excavation and backfilling works for temporary reclamation shall have no contact with seawater. In case the DCS would be operated during the dredging period of CKR, silt screen 	sediment suspension during dredging if the District Cooling System for Kai Tak Development would be operated in the same period	Contractor	Kai Tak Barging Point during dredging works	Dredging period	N/A V V N/A N/A
S6.9.2	W9	 shall be provided for WSR2. Handling of Dredged Sediment / Barging Operation: All barges should be fitted with tight bottom seals to prevent leakage of materials during transport; Barges or hoppers should not be filled to a level that will cause overflow of materials or polluted water during loading or transportation; All vessels should be sized so that adequate clearance is maintained between vessels and the seabed in all tide conditions, to ensure that undue turbidity is not generated by turbulence from vessel movement or propeller wash; and Loading of barges and hoppers should be controlled to prevent splashing of material into the surrounding water. Mitigation measures for land-based activities as outlined above should be applied to minimise water quality impacts from site runoff and open stockpile spoils at the proposed barging facilities where appropriate. 	disturbance during dredged sediment handling/barging operation	Contractor	All land- based site and proposed Kwai Chung barging point	Construction stage	N/A V V V N/A

EIA Ref.	EM&A	Recommended Mitigation Measures	Objectives of the	Who to	Location of the	When to	Implementation
	Log Ref		Recommended	implement the	measure	implement the	Status
			Measures & Main	measures?		measures?	
			Concern to				
			Address				
S6.9	W10	Implement a marine water quality monitoring programme	Monitor marine	Contractor	At identified	Prior to and	N/A
			water quality prior		monitoring	during dredging	
			to and during		location	period	
			dredging period				

EIA Ref.	EM&A Log Ref	Recommended Mitigation Measures	Objectives of the Recommended Measures & Main Concern to Address	Who to implement the measures?	Location of the measure	When to implement the measures?	Implementation Status
Waste Man	agement (C	onstruction Waste)					
S7.4.1	WM1	 On-site sorting of C&D material Geological assessment should be carried out by competent persons on site during excavation to identify materials which are not suitable to use as aggregate in structural concrete (e.g. volcanic rock, Aplite dyke rock, etc). Volcanic rock and Aplite dyke rock should be separated at the source sites as far as practicable and stored at designated stockpile areas preventing them from delivering to crushing facilities. The crushing plant operator should also be reminded to set up measures to prevent unsuitable rock from ended up at concrete batching plants and be turned into concrete for structural use. Details regarding control measures at source site and crushing facilities should be submitted by the Contractors for the Engineer to review and agree. In addition, site records should also be kept for the types of rock materials excavated and the traceability of delivery will be ensured with the implementation of Trip Ticket System and enforced by site supervisory staff as stipulated under DEVB TC(W) No. 6/2010 for tracking of the correct delivery to the rock crushing facilities for processing into aggregates. Alternative disposal option for the reuse of volcanic rock and Aplite Dyke rock, etc should also be explored. 	concrete batching plants and be turned into concrete for structural use	Contractor	All construction sites	Construction stage	V
S7.5.1	WM2	 <u>Construction and Demolition Material</u> Maintain temporary stockpiles and reuse excavated fill material for backfilling and reinstatement; Carry out on-site sorting; Make provisions in the Contract documents to allow and promote the use of recycled aggregates where appropriate; Adopt 'Selective Demolition' technique to demolish the existing structures and facilities with a view to recovering broken concrete effectively for recycling purpose, where possible; Implement a trip-ticket system for each works contract to ensure that the disposal of C&D materials are properly documented and verified; and Implement an enhanced Waste Management Plan similar to ETWBTC (Works) No. 19/2005 – "Environmental Management on Construction Sites" to encourage on-site sorting of C&D materials and to minimize their generation during the course of 	generation and recycle the C&D materials as far as practicable so as to reduce the amount for final disposal	Contractor	All construction sites	Construction stage	V V V V V
S7.5.1	WM3	 construction. <u>C&D Waste</u> Standard formwork or pre-fabrication should be used as far as practicable in order to 	Good site practice to minimize the waste	Contractor	All construction	Construction stage	V

EIA Ref.	EM&A	Recommended Mitigation Measures	Objectives of the	Who to	Location of	When to	Implementation
	Log Ref		Recommended	implement	the measure	implement the	Status
			Measures & Main	the		measures?	
			Concern to Address	measures?			
		minimise the arising of C&D materials. The use of more durable formwork or plastic facing			sites		
		for the construction works should be considered. Use of wooden hoardings should not be					
		used, as in other projects. Metal hoarding should be used to enhance the possibility of	as practicable so as to				
		recycling. The purchasing of construction materials will be carefully planned in order to	reduce the amount for				
		avoid over ordering and wastage.	final disposal				
		 The Contractor should recycle as much of the C&D materials as possible on-site. Public 					V
		fill and C&D waste should be segregated and stored in different containers or skips to					
		enhance reuse or recycling of materials and their proper disposal. Where practicable,					
		concrete and masonry can be crushed and used as fill. Steel reinforcement bar can be					
		used by scrap steel mills. Different areas of the sites should be considered for such					
		segregation and storage.					
S7.5.1	WM5	Land-based and Marine-based Sediment	To control pollution due	Contractor	Along CKR	Construction	N/A
		• All construction plant and equipment shall be designed and maintained to minimize the	to marine sediment		alignment	Stage	
		risk of silt, sediments, contaminants or other pollutants being released into the water					
		column or deposited in the locations other than designated location;					
		• All vessels shall be sized such that adequate draft is maintained between vessels and the					
		sea bed at all states of the tide to ensure that undue turbidity is not generated by					
		turbulence from vessel movement or propeller wash;					
		• Before moving the vessels which are used for transporting dredged material, excess					
		material shall be cleaned from the decks and exposed fittings of vessels and the excess					
		materials shall never be dumped into the sea except at the approved locations;					
		 Adequate freeboard shall be maintained on barges to ensure that decks are not washed 					
		by wave action.					
		The Contractors shall monitor all vessels transporting material to ensure that no dumping					
		outside the approved location takes place. The Contractor shall keep and produce logs					
		and other records to demonstrate compliance and that journeys are consistent with					
		designated locations and copies of such records shall be submitted to the engineers;					
		 The Contractors shall comply with the conditions in the dumping licence. 					
		 All bottom dumping vessels (Hopper barges) shall be fitted with tight fittings seals to their 					
		bottom openings to prevent leakage of material;					
		 The material shall be placed into the disposal pit by bottom dumping; 					
		 Contaminated marine mud shall be transported by spit barge of not less than 750m³ 					
		capacity and capable of rapid opening and discharge at the disposal site;					
	l	capacity and capable of rapid opening and discharge at the disposal Sile,					

EIA Ref.	EM&A Log Ref	Recommended Mitigation Measures	Objectives of the Recommended Measures & Main Concern to Address	Who to implement the measures?	Location of the measure	When to implement the measures?	Implementation Status
		 Discharge shall be undertaken rapidly and the hoppers shall be closed immediately. Material adhering to the sides of the hopper shall not be washed out of the hopper and the hopper shall remain closed until the barge returns to the disposal site. For Type 3 special disposal treatment, sealing of contaminant with geosynthetic containment before dropping into designated mud pit would be a possible arrangement. A geosynthetic containment method is a method whereby the sediments are sealed in geosynthetic containers and, the containers would be dropped into the designated contaminated mud pit where they would be covered by further mud disposal and later by the mud pit capping at the disposal site, thereby fulfilling the requirements for fully confined mud disposal. 					
S7.5.1	WM6	 <u>Chemical Waste</u> Chemical waste that is produced, as defined by Schedule 1 of the Waste Disposal (Chemical Waste) (General) Regulation, should be handled in accordance with the Code of Practice on the Packaging, Labelling and Storage of Chemical Wastes. Containers used for the storage of chemical wastes should be suitable for the substance they are holding, resistant to corrosion, maintained in a good condition, and securely closed; have a capacity of less than 450 liters unless the specification has been approved by the EPD; and display a label in English and Chinese in accordance with instructions 	proper storage, handling and disposal.	Contractor	All construction sites	Construction stage	V V
		 prescribed in Schedule 2 of the regulation. The storage area for chemical wastes should be clearly labelled and used solely for the storage of chemical waste; enclosed on at least 3 sides; have an impermeable floor and bunding of sufficient capacity to accommodate 110% of the volume of the largest container or 20 % of the total volume of waste stored in that area, whichever is the greatest; have adequate ventilation; covered to prevent rainfall entering; and arranged so that incompatible materials are adequately separated. 					V
		 Disposal of chemical waste should be via a licensed waste collector; be to a facility licensed to receive chemical waste, such as the Chemical Waste Treatment Centre which also offers a chemical waste collection service and can supply the necessary storage containers; or be to a reuser of the waste, under approval from the EPD. 					V

EIA Ref.	EM&A	Recommended Mitigation Measures	Objectives of the	Who to	Location of	When to	Implementation
	Log Ref		Recommended	implement	the measure	implement the	Status
			Measures & Main	the		measures?	
			Concern to Address	measures?			
S7.5.1	WM7	General Refuse	Minimize production of the	Contractor	All	Construction	
		• General refuse generated on-site should be stored in enclosed bins or compaction units	general refuse and avoid		construction	stage	V
		separately from construction and chemical wastes.	odour, pest and litter		sites		
		• A reputable waste collector should be employed by the Contractor to remove general	impacts				V
		refuse from the site, separately from construction and chemical wastes, on a daily basis					
		to minimize odour, pest and litter impacts. Burning of refuse on construction sites is					
		prohibited by law.					
		 Aluminium cans are often recovered from the waste stream by individual collectors if they 					V
		are segregated and made easily accessible. Separate labelled bins for their deposit should					
		be provided if feasible.					
		 Office wastes can be reduced through the recycling of paper if volumes are large enough 					V
		to warrant collection. Participation in a local collection scheme should be considered by					
		the Contractor.					

EIA Ref.	EM&A	Recommended Mitigation Measures	Objectives of the	Who to	Location of the		Implementation
	Log Ref		Recommended	implement the	measure	implement the	Status
			Measures & Main	measures?		measures?	
			Concern to Address				
Land Conta	mination						
S8.10,	LC1	Land contamination investigation works (including field works and laboratory testing at the	Minimize the	Contractor	EBH1, EBH2	Commencement	
S8.12 &		Kowloon City Ferry Pier Public Transport Interchange (KCFP-PTI) and the To Kwa Wan	potentially adverse		and EBH3	of construction	
Appendi		Vehicle Examination Centre (TKW-VEC) were carried out from 14 April 2018 to 2 January	environmental			works at the	
x 8.4		2019. In order to minimise the potentially adverse environmental impacts arising from the	impacts arising from			Kowloon City	
		handling of potentially contaminated materials, the following environmental mitigation	the handling			Ferry Pier Public	
		measures are proposed during the course of soil excavation, stockpiling and backfilling works:	of potentially			Transport	
		• Excavation profiles must be properly designed and executed.	contaminated			Interchange (PTI)	V
		• Stockpiling site(s) shall be lined with impermeable sheeting and bunded. Stockpiles shall	materials			(for EBH1 &	V
		be fully covered by impermeable sheeting to reduce dust emission.				EBH2) and the	
		• Excavation and stockpiling should be carried out during dry season as far as possible to				works area	V
		minimise potentially contaminated runoffs from the Concerned Soil.				adjacent to the	
		• The truck transferring Concerned Soil shall be covered entirely by impervious sheeting to				To Kwa Wan	V
		ensure that the dusty materials do not leak from the truck.				Vehicle	
		• Temporary fencing or warning ribbons will be provided to the boundary of excavation,				Examination	V
		slope crest and temporarily stockpiled areas. Where necessary, the exposed areas should				Centre (for	
		be temporarily covered with impermeable sheeting during heavy rainstorm.				EBH3)	

EIA Ref.	EM&A Log Ref	Recommended Mitigation Measures	Objectives of the Recommended Measures & Main Concern to Address	Who to implement the measures?	Location of the measure	When to implement the measures?	Implementation Status
S10.10.1 Table 10.11	LV3	 <u>Good Site Management</u> Large temporary stockpiles of excavated material shall be covered with unobtrusive sheeting to prevent dust and dirt spreading to adjacent landscape areas and vegetation, and to create a neat and tidy visual appearance. Construction plant and building material shall be orderly and carefully stored in order to create a neat and tidy visual appearance. 		Contractor	Within Project Site	Construction Phase	V
S10.10.1 Table 10.11	LV4	 <u>Screen Hoarding</u> <u>Decorative screen hoarding should be erected to screen the public from the construction area. It should be designed to be compatible with the existing urban context.</u> 	Minimize visual impact	Contractor	Within Project Site	Construction Phase	V
S10.10.1 Table 10.11	LV5	 <u>Lighting Control during Construction</u> All lighting in the construction site shall be carefully controlled to minimize light pollution and night-time glare to nearby residencies and GIC. The contractor shall consider other security measures, which shall minimize the visual impacts. 		Contractor	Within Project Site	Construction Phase	V
S10.10.1 Table 10.11	LV6	 <u>Erosion Control</u> The potential for soil erosion shall be reduced by minimizing the extent of vegetation disturbance on site and by providing a protective cover over newly exposed soil. 	Minimize landscape impact	Contractor	Within Project Site	Construction Phase	V
S10.10.1 Table 10.11	LV7	 <u>Tree Protection & Preservation</u> Carefully protected during construction. Tree protection measures will be detailed at the Tree Removal Application stage and plans submitted to the relevant Government Department for approval in due course in accordance with ETWB TC no.3/2006. 		Contractor	Within Project Site	Design and Construction Phase	V
S10.10.1 Table 10.11	LV9	 <u>Compensatory Planting</u> For trees unavoidably affected by the Project that have to be removed, where practical transplantation will be chosen as the top priority method of removal but if this is not possible or practical compensatory planting will be provided for trees unavoidably felled. All felled trees shall be compensated for by planting trees to the satisfaction of relevant Government departments. Required numbers and locations of compensatory trees shall be determined and agreed separately with Government during the Tree Felling Application process under ETWBTC 3/2006. Compensatory tree planting may be incorporated into public open spaces and along roadside amenity areas affected by the construction works and therefore be part of the bigger wider planting plans. Onsite compensation planting is preferred but if necessary, 		Contractor	Within Project Site and designated off-site locations	Construction Phase	N/A

EIA Ref.	EM&A Log Ref	Recommended Mitigation Measures	Objectives of the Recommended Measures & Main Concern to Address	Who to implement the measures?	Location of the measure	When to implement the measures?	Implementation Status
		additional receptor sites outside the Works Area shall be agreed separately with Government during the Tree Felling Application process.					
S10.10.1 Table 10.11	LV10	 <u>Screen Planting</u> Tall screen/buffer trees, shrubs and climbers should be planted, in so far as is possible, to soften and screen proposed structures such as roads and central strip, vertical edges and buildings and to enhance streetscape greening effect where appropriate. Indiscriminate use of trees for screening must be avoided and the principle of 'right tree for the right place' must be followed. This detail will be provided at the Detailed Design stage. This measure may additionally form part of the compensatory planting and will improve and create a pleasant pedestrian environment. 	landscape.	Contractor	Within Project Site	Construction Phase	N/A
S10.10.1 Table 10.11	LV11	 <u>Green Roof</u> <u>Green Roof</u> Roof greening will be established on ventilation and administration buildings to reduce exposure to untreated concrete surfaces and particularly mitigate visual impact to VSRs at high levels. 		Contractor	Within Project Site	Construction Phase	N/A
S10.10.1 Table 10.11	LV12	 <u>Reinstatement</u> All works areas, excavated areas and disturbed areas for tunnel construction and temporary road diversion or any other proposed works shall be reinstated to former conditions or better, with reasonable landscape treatment and to the satisfaction of the relevant Government departments. (Specific mitigation for disturbance to public open space is detailed separately under LV14) 		Contractor	Within Project Site	Construction Phase	N/A
S10.10.1 Table 10.11	LV14	 <u>Landscape enhancement</u> Implement a comprehensive landscape plan to maximize the greening opportunity and create a unique landscape for the project to blend in with the surrounding, including in reprovisioned areas. In particular: landscape enhancement of re-provisioned Public Transport Interchange; landscape deck on tunnel portals; viaduct planters for trailer planting; vertical greening of piers and walls with climbers or trailer planting; roadside planting i.e. planting along central dividers and on road islands e.g. in the middle of roundabouts. (Roadside planting i.e. at the road edge and not in the central divider or road island, and vertical greening may be considered part of Screen Planting). Purpose-built maintenance access without temporary traffic arrangement must be 		Contractor	Along tunnel alignment	Construction phase	N/A

EIA Ref.	EM&A	Recommended Mitigation Measures	Objectives of the	Who to	Location of	When to	Implementation
	Log Ref		Recommended	implement the	the measure	implement the	Status
			Measures & Main	measures?		measures?	
			Concern to Address				
		provided and detailed design of landscape decks and planting, including details of					
		maintenance access locations, will be sent to maintenance and management parties for					
		endorsement and ensures these mitigation measures are feasible.					

EIA Ref.	EM&A Log Ref	Recommended Mitigation Measures	Objectives of the Recommended Measures & Main Concern to Address	Who to implement the measures?	Location of the measure	When to implement the measures?	Implementation Status
Cultural Her	ritage Impac	t (Construction and Operational Phase)	•			•	
S11.4.4	CH1	 The contractor should be alerted during the construction on the possibility of locating archaeological remains and as a precautionary measure, AMO shall be informed immediately in case of discovery of antiquities or supposed antiquities in the subject sites. 	heritage items which may	Contractor	During construction works for cut and cover tunnels	During the construction phase	N/A
S11.6 para 3	CH2	 The dredging contractor should be alerted during the construction on the possibility of locating archaeological remains, such as cannon and AMO shall be informed immediately in case of discovery of antiquities or supposed antiquities in the subject areas. 	heritage items which may	Contractor	During construction of underwater tunnel (north of To Kwa Wan Typhoon Shelter)	During the construction phase	N/A
S12.6.1, Table 12.2	CH8	 A monitoring system for settlement, vibration and tilting will be determined and implemented pending determination of the future grading. A monitoring proposal will be submitted to AMO before commencement of work if a historic building grade is accorded. 	from damage from	Contractor	Kowloon City Ferry Pier (CKR-13)	During the construction phase	N/A
S12.6.1, Table 12.2	CH9	 No mitigation is required at present. If the public pier is granted Grade 1, Grade 2 or Grade 3 status, the mitigation will be revised to adhere to the requirements for protective measures for Graded Historic Buildings 		Contractor	Ma Tau Kok Public Pier (CKR-16)	During the construction phase	N/A
S12.6.1, Table 12.2	CH10	 A monitoring system for settlement, vibration and tilting will be determined and implemented pending determination of the future grading. A monitoring proposal will be submitted to AMO before commencement of work if a historic building grade is accorded. 	from damage from	Contractor	The Kowloon City Vehicular Ferry Pier (CKR-17)	During the construction phase	N/A

EIA Ref.	EM&A	Recommended Mitigation Measures	Objectives of the	Who to	Location of	When to implement the	Implementation
	Log Ref		Recommended	implement	the measure	measures?	Status
			Measures & Main	the			
			Concern to Address	measures?			
EM&A Pro	oject						
S13.2	EM1	An Independent Environmental Checker needs to be	Control EM&A	Highways	All	Construction stage	V
		employed as per the EM&A Manual.	Performance	Department	construction		
					sites		
S13.2	EM2	1) An Environmental Team needs to be employed as per the	Perform environmental	Highways	All	Construction	V
-13.4		EM&A Manual.	monitoring & auditing	Department /	construction	stage	
		2) Prepare a systematic Environmental Management		Contractor	sites		V
		Plan to ensure effective implementation of the mitigation					
		measures.					
		3) An environmental impact monitoring needs to be					V
		implementing by the Environmental Team to ensure all					
		the requirements given in the EM&A Manual are fully					
		complied with.					

Legends:

V = implemented;

X = not implemented;

@ = partially implemented;

N/A = not applicable

APPENDIX D

Summary of Action and Limit Levels

Appendix D – Summary of Action and Limit Levels

Table 1Action and Limit Levels for 24-hour TSP

ID	Location	Location Action Level	
E-A14a	Block B of Merit Industrial Centre	197.3 μg/m³	260 μg/m³

Table 2Action and Limit Levels for 1-hour TSP

ID	Location	Location Action Level	
E-A14a	Block B of Merit Industrial Centre	302.4 µg/m ³	500 μg/m³

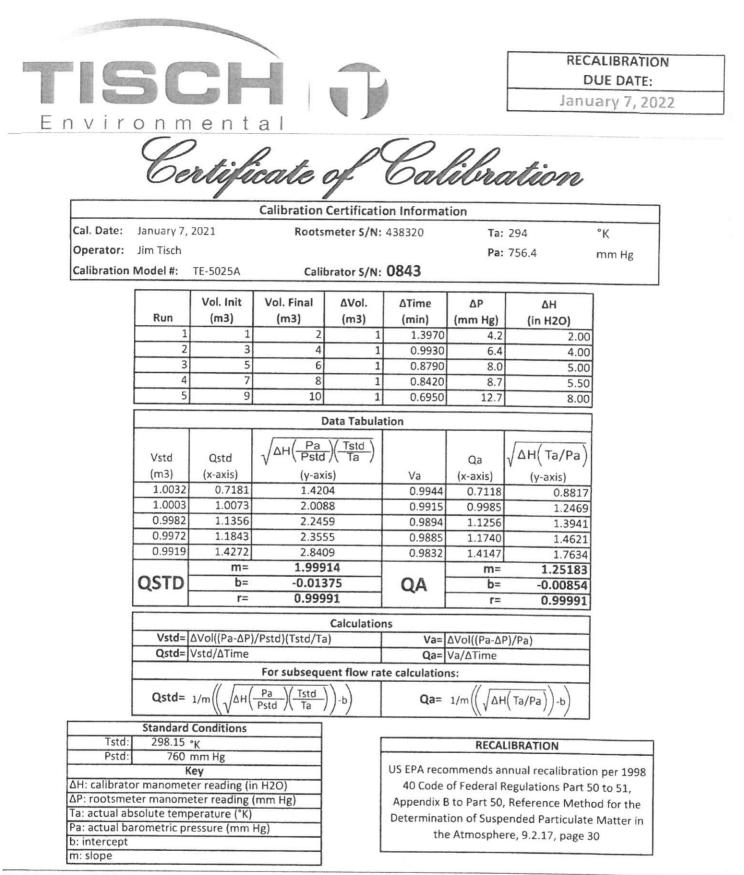
Table 3Action and Limit Levels for Construction Noise

(0700 – 1900 hrs of normal weekdays)

ID	Location	Action Level	Limit Level
E-N12a	19 Hing Yan Street	When one documented complaint is received	75 dB(A)
E-N21a	Block B of Merit Industrial Centre	When one documented complaint is received	75 dB(A)

APPENDIX E

Calibration Certificates of Equipments



Tisch Environmental, Inc.

145 South Miami Avenue

Village of Cleves, OH 45002

www.tisch-env.com TOLL FREE: (877)263-7610 FAX: (513)467-9009

AECOM Asia Company Limited <u>Tisch TSP Mass Flow Controlled High Volume Air Sampler</u> <u>Field Calibration Report</u>

Block B, Merit Industrial Centre (E-A14a)	Operator:	Choi Wing Ho	
16/7/2021	Next Due Date:	16/9/2021	
TE-5170	Serial No.	10380	
A-001-15T			
	16/7/2021 TE-5170	16/7/2021 Next Due Date: TE-5170 Serial No.	16/7/2021 Next Due Date: 16/9/2021 TE-5170 Serial No. 10380

		Ambient Condition	
Temperature, Ta (K)	304	Pressure, Pa (mmHg)	755.1

Orifice Transfer Standard Information						
Serial No:	843	Slope, mc	1.99914	Intercept, bc	-0.1375	
Last Calibration Date:	7-Jan-21	mc x Qstd + bc = [H x (Pa/760) x (298/Ta)] ^{1/2}				
Next Calibration Date:	7-Jan-22					

Calibration of TSP Sampler							
		Orfice	-	HV	S Flow Recorder		
Resistance Plate No.	DH (orifice), in. of water	[DH x (Pa/760) x (298/Ta)] ^{1/2}	Qstd (m ³ /min) X - axis	Flow Recorder Reading (CFM)	Continuous Flow Recorder Reading IC (CFM) Y-axis		
18	7.0	2.61	1.37	44.0	43.42		
13	6.0	2.42	1.28	40.0	39.48		
10	5.0	2.21	1.17	35.0	34.54		
7	4.2	2.02	1.08	30.0	29.61		
5	3.0	1.71	0.92	23.0	22.70		
By Linear Regression of Y on X Slope, mw =46.6345 Intercept, bw =20.4247 Correlation Coefficient* =0.9986 *If Correlation Coefficient < 0.990, check and recalibrate.							
		Set Point C	alculation				
		take Qstd = 1.30m ³ /min					
From the Regression	on Equation, the "Y	" value according to					
mw x Qstd + bw = IC x [(Pa/760) x (298/Ta)] ^{1/2} Therefore, Set Point; IC = (mw x Qstd + bw) x [(760 / Pa) x (Ta / 298)] ^{1/2} = 40.73							
Remarks:	Remarks:						

QC Reviewer: ______S_____A

ature:

Date: 16/07/21

C:\Old data\HVS Calibration Certificate (Existing)\Cer

AECOM Asia Company Limited <u>Tisch TSP Mass Flow Controlled High Volume Air Sampler</u> <u>Field Calibration Report</u>

Block B, Merit Industrial Centre (E-A14a)	Operator:	Choi Wing Ho	
16/9/2021	Next Due Date:	16/11/2021	
TE-5170	Serial No.	10380	
A-001-15T			
	16/9/2021 TE-5170	16/9/2021 Next Due Date: TE-5170 Serial No.	16/9/2021 Next Due Date: 16/11/2021 TE-5170 Serial No. 10380

Ambient Condition					
Temperature, Ta (K)	303	Pressure, Pa (mmHg)	755.8		

Orifice Transfer Standard Information						
Serial No:	843	Slope, mc	1.99914	Intercept, bc	-0.1375	
Last Calibration Date:	7-Jan-21	- mc x Qstd + bc = [H x (Pa/760) x (298/Ta)] ^{1/2}				
Next Calibration Date:	7-Jan-22					

		Calibration of	TSP Sampler		
		Orfice		HV	S Flow Recorder
Resistance Plate No.	DH (orifice), in. of water	[DH x (Pa/760) x (298/Ta)] ^{1/2}	Qstd (m ³ /min) X - axis	Flow Recorder Reading (CFM)	Continuous Flow Recorder Reading IC (CFM) Y-axis
18	6.9	6.9 2.60		45.0	44.50
13	6.0	2.42	1.28	40.0	39.56
10	5.0	2.21	1.17	35.0	34.61
7	4.1	2.00	1.07	30.0	29.67
5	3.0	1.71	0.93	22.0	21.76
Correlation Coeffice		0.9989 ock and recalibrate.	-		
			Calculation		
From the TSP Field	Calibration Curve	, take Qstd = 1.30m ³ /min			
From the Regression	on Equation, the "Y	" value according to			
Therefore, Set Poir	nt; IC = (mw x Qsto	mw x Qstd + bw = IC x d + bw) x [(760 / Pa) x (Ta / 298		a)] ^{1/2}	41.36
Remarks:					

QC Reviewer: WS CI-IAN

e Al

Date: 16/9/21

EQUIPMENT CALIBRATION RECORD

Type: Manufacturer/Brand: Model No.: Equipment No.: Sensitivity Adjustment Scale Setting:			SIBATA LD-3 A.005.09 797 CPM				-
Operator:			Mike She	k (MSKM)			-
Standard I	Equimment						
Equipment: Venue: Model No.: Serial No.: Last Calibration Date:			Fanling G TE-5170 3154				-
Calibration	n Result						
Sensitivity Adjustment Scale Setting (Befor Sensitivity Adjustment Scale Setting (After						797 797	СРМ
Hour	Date	Time	Ambient	Condition	Concentration (1)	Total Count (2)	Count/
	(dd/mm/yy)		Temp (°C)	R.H.(%)	(mg/m3)		Minute ③
					Y-axis		X-axis
1	30/04/21	9:30-10:30	28.0	78	0.04950	1980	33.00
2	30/04/21	10:30-11:30	28.0	78	0.05045	2030	33.83
3	30/04/21	11:30-12:30	28.0	78	0.05250	2120	35.33
Note:	430/04/2112:30-13:3028.0780.05520231038.50Note:1 Monitoring data was measured by High Volume Sampler (2) Total Count was logged by Laser Dust Monitor (3) Count/minute was calculated by (Total Count/60)38.50						38.50
By Linear F	Regression of Y o	n X					
	Slope (K-factor)	:	0.0015				
	Correlation coef	ficient:	0.9997				
Validity of Calibration Record:		30-Apr-22					
Remarks:							
						·	

QC Reviewer: YWFmg Signature: Date: 3-May 21

EQUIPMENT CALIBRATION RECORD

Type:			Laser Dus	st Monito	r		
Manufact	urer/Brand:		SIBATA				-
Model No	.:		LD-3				-
Equipmen	t No.:		A.005.10	а			-
Sensitivity	Adjustment Sca	le Setting:	753 CPM				_
Operator:			Mike She	k (MSKM)			-
							-
Standard I	Equimment						
Equipmen	t:		High Volu	ime Samp	ler		_
Venue:			Fanling G	overnmer	nt Secondary Scho	ol	
Model No	.:		TE-5170				-
Serial No.:			3154				
Last Calibr	ation Date:		23-Apr-22	1		10	
Calibration	n Result		-				
	Adjustment Sca					753	СРМ
Sensitivity	Adjustment Sca	le Setting (After	Calibratio	n):		753	СРМ
r							
Hour	Date	Time	Ambient	Condition	Concentration	Total Count (2)	Count/
	(dd/mm/yy)		Temp (°C)	R.H.(%)	(mg/m3)		Minute(3)

	(dd/mm/yy)		Temp (°C)	R.H.(%)	(mg/m3)		Minute ③
					Y-axis		X-axis
1	30/04/21	9:30-10:30	28.0	78	0.04950	1945	32.42
2	30/04/21	10:30-11:30	28.0	78	0.05045	2010	33.50
3	30/04/21	11:30-12:30	28.0	78	0.05250	2110	35.17
4	30/04/21	12:30-13:30	28.0	78	0.05520	2310	38.50
Note:	(1) Monitoring	data was measu	red by Hig	h Volume	Sampler		

1 Monitoring data was measured by High Volume Sampler

(2) Total Count was logged by Laser Dust Monitor

③ Count/minute was calculated by (Total Count/60)

By Linear Regression of Y on X		
Slope (K-factor):	0.0015	
Correlation coefficient:	0.9994	
Validity of Calibration Record:	30-Apr-22	

Remarks:

QC Reviewer:

Yuring Signature: Y Date: 3-May-21





CERTIFICATE OF CALIBRATION

Certificate No.:	20CA1019 02-01		Page	1	of	2
Item tested						
Description:	Sound Level Mete	r (Type 1)	Microphone	P	Preamp	
Manufacturer:	B&K	())/	B&K		3 & K	
Type/Model No.:	2250		4950		C0032	
Serial/Equipment No.:	3001291		3005374		3853	
Adaptors used:	-		-	-		
Item submitted by						
Customer Name:	AECOM ASIA CO	LIMITED				
Address of Customer:	-					
Request No.:	-					
Date of receipt:	19-Oct-2020					
Date of test:	22-Oct-2020					
Reference equinment	used in the calib	ration				
relefence equipment						
Description:	Model:	Serial No.	Expiry Date:	т	raceable	e to:
	Model: B&K 4226	Serial No. 2288444	Expiry Date: 23-Aug-2021		raceable	
Description:				c		
Description: Multi function sound calibrator	B&K 4226	2288444	23-Aug-2021	c	IGISMEC	
Description: Multi function sound calibrator Signal generator	B&K 4226	2288444	23-Aug-2021	c	IGISMEC	
Description: Multi function sound calibrator Signal generator Ambient conditions	B&K 4226 DS 360	2288444	23-Aug-2021	c	IGISMEC	

Test specifications

- 1, The Sound Level Meter has been calibrated in accordance with the requirements as specified in BS 7580: Part 1: 1997 and the lab calibration procedure SMTP004-CA-152.
- 2, The electrical tests were performed using an electrical signal substituted for the microphone which was removed and replaced by an equivalent capacitance within a tolerance of ±20%.

3. The acoustic calibration was performed using an B&K 4226 sound calibrator and corrections was applied for the difference between the free-field and pressure responsess of the Sound Level Meter.

Test results

This is to certify that the Sound Level Meter conforms to BS 7580: Part 1: 1997 for the conditions under which the test was performed.

Details of the performed measurements are presented on page 2 of this certificate.

Actual Measurement data are documented on worksheets.

Approved Signatory:

Feng Jung

Date: 23-Oct-2020

Company Chop:

Comments: The results reported in this certificate refer to the condition of the instrument on the date of calibration and carry no implication regarding the long-term stability of the instrument. The results apply to the item as received.

© Soils & Materials Engineering Co., Ltd.

Form No.CARP152-1/Issue 1/Rev.C/01/02/2007

HKAS has accredited this laboratory (Reg. No. HOKLAS 028) under HOKLAS for specific calibration activities as listed in the HOKLAS directory of accredited laboratories. The results shown in this certificate are traceable to the International System of Units (SI) or recognised measurement standards. The results relate only to the item(s) calibrated. This certificate shall not be reproduced except in full without approval of the laboratory.



综合試驗有限公司 SOILS & MATERIALS ENGINEERING CO., LTD. 香港新界葵涌永基路22-24號好爸爸創科大廈 Good Ba Ba Hitech Building, Nos. 22-24 Wing Kei Road, Kwai Chung, New Territories, Hong Kong

Tel: (852) 2873 6860 Fax: (852) 2555 7533 E-mail: smec@cigismec.com Website: www.cigismec.com



CERTIFICATE OF CALIBRATION

(Continuation Page)

Certificate No.:

20CA1019 02-01

Page

of

2

2

1, Electrical Tests

The electrical tests were performed using an equivalent capacitance substituted for the microphone. The results are given in below with test status and the estimated uncertainties. The "Pass" means the result of the test is inside the tolerances stated in the test specifications. The "-" means the result of test is outside these tolerances.

Test:	Subtest:	Status:	Expanded Uncertanity (dB)	Coverage Factor
Self-generated noise	A	Pass	0.3	
g	C	Pass	0.8	
	Lin	Pass	1.6	
Linearity range for Leg	At reference range, Step 5 dB at 4 kHz	Pass	0.3	
, , ,	Reference SPL on all other ranges	Pass	0.3	
	2 dB below upper limit of each range	Pass	0.3	
	2 dB above lower limit of each range	Pass	0.3	
Linearity range for SPL	At reference range, Step 5 dB at 4 kHz	Pass	0.3	
Frequency weightings	A	Pass	0.3	
	С	Pass	0.3	
	Lin	Pass	0.3	
Time weightings	Single Burst Fast	Pass	0.3	
	Single Burst Slow	Pass	0.3	
Peak response	Single 100µs rectangular pulse	Pass	0.3	
R.M.S. accuracy	Crest factor of 3	Pass	0.3	
Time weighting I	Single burst 5 ms at 2000 Hz	Pass	0.3	
	Repeated at frequency of 100 Hz	Pass	0.3	
Time averaging	1 ms burst duty factor 1/10 ³ at 4kHz	Pass	0.3	
	1 ms burst duty factor 1/10 ⁴ at 4kHz	Pass	0.3	
Pulse range	Single burst 10 ms at 4 kHz	Pass	0.4	
Sound exposure level	Single burst 10 ms at 4 kHz	Pass	0.4	
Overload indication	SPL	Pass	0.3	
	Leq	Pass	0.4	

2, Acoustic tests


The complete sound level meter was calibrated on the reference range using a B&K 4226 acoustic calibrator with 1000Hz and SPL 94 dB. The sensitivity of the sound level meter was adjusted. The test result at 125 Hz and 8000 Hz are given in below with test status and the estimated uncertainties.

Test:	Subtest	Status	Expanded Uncertanity (dB)	Coverage Factor
Acoustic response	Weighting A at 125 Hz	Pass	0.3	
	Weighting A at 8000 Hz	Pass	0.5	

3, Response to associated sound calibrator

N/A

The expanded uncertainties have been calculated in accordance with the ISO Publication "Guide to the expression of uncertainty in measurement", and gives an interval estimated to have a level of confidence of 95%. A coverage factor of 2 is assumed unless explicitly stated.



The standard(s) and equipment used in the calibration are traceable to national or international recognised standards and are calibrated on a schedule to maintain the required accuracy level.

© Soils & Materials Engineering Co., Ltd.

Form No.CARP152-2/Issue 1/Rev.C/01/02/2007

HKAS has accredited this laboratory (Reg. No. HOKLAS 028) under HOKLAS for specific calibration activities as listed in the HOKLAS directory of accredited laboratories. The results shown in this certificate are traceable to the International System of Units (SI) or recognised measurement standards. The results relate only to the item(s) calibrated. This certificate shall not be reproduced except in full without approval of the laboratory.





CERTIFICATE OF CALIBRATION

21CA0309 02			Page	1 of 2	
	(Type 1)	,	Microphone	Pream	
		,			
		,			
2644597		,	2879980	29398	
-		,	-	-	
AECOM ASIA CO	LTD				
-					
-					
09-Mar-2021					
22-Mar-2021					
used in the calibr	ation				
Model:	Serial No.		Expiry Date:	Traceable to:	
B&K 4226	2288444		23-Aug-2021	CIGISMEC	
DS 360	33873		19-May-2021	CEPREI	
22 ± 1 °C					
55 ± 10 %					
	B & K 2270 2644597 - AECOM ASIA CO - - 09-Mar-2021 22-Mar-2021 used in the calibr Model: B&K 4226	2270 2644597 - AECOM ASIA CO LTD - - 09-Mar-2021 22-Mar-2021 used in the calibration Model: Serial No. B&K 4226 2288444	B & K 2270 2644597 - AECOM ASIA CO LTD - 09-Mar-2021 22-Mar-2021 used in the calibration Model: Serial No. B&K 4226 2288444	B & K 2270 , 4950 2644597 , 2879980 	B & K B & K B & K 2270 4950 ZC0032 2644597 2879980 29398 - - - AECOM ASIA CO LTD - - - - - 09-Mar-2021 - - used in the calibration Expiry Date: Traceable to: B&K 4226 2288444 23-Aug-2021 CIGISMEC

- 1, The Sound Level Meter has been calibrated in accordance with the requirements as specified in BS 7580: Part 1: 1997 and the lab calibration procedure SMTP004-CA-152.
- 2. The electrical tests were performed using an electrical signal substituted for the microphone which was removed and replaced by an equivalent capacitance within a tolerance of <u>+</u>20%.
- The acoustic calibration was performed using an B&K 4226 sound calibrator and corrections was applied for the difference between the free-field and pressure responsess of the Sound Level Meter.

Test results

This is to certify that the Sound Level Meter conforms to BS 7580: Part 1: 1997 for the conditions under which the test was performed.

Details of the performed measurements are presented on page 2 of this certificate.

Actual Measurement data are documented on worksheets.

Approved Signatory:

Feng Jungi

24-Mar-2021 Company Chop:



Comments: The results reported in this certificate refer to the condition of the instrument on the date of calibration and carry no implication regarding the long-term stability of the instrument. The results apply to the item as received.

Date:

© Soils & Materials Engineering Co., Ltd.

Form No.CARP152-1/Issue 1/Rev.C/01/02/2007



SUILS & MATERIALS ENGINEERING CO., LTD. 香港新界葵涌永基路22-24號好爸爸創科大廈

Good Ba Ba Hitech Building, Nos. 22-24 Wing Kei Road, Kwai Chung, New Territories, Hong Kong Tel: (852) 2873 6860 Fax: (852) 2555 7533 E-mail: smec@cigismec.com Website: www.cigismec.com



2

CERTIFICATE OF CALIBRATION

(Continuation Page)

Certificate No.:

21CA0309 02

2 of

Page

1, Electrical Tests

The electrical tests were perfomed using an equivalent capacitance substituted for the microphone. The results are given in below with test status and the estimated uncertainties. The "Pass" means the result of the test is inside the tolerances stated in the test specifications. The "-" means the result of test is outside these tolerances.

Test:	Subtest:	Status:	Uncertanity (dB) / Coverage Factor
Self-generated noise	А	Pass	0.3
	С	Pass	1.0 2.1
	Lin	Pass	2.0 2.2
Linearity range for Leq	At reference range, Step 5 dB at 4 kHz	Pass	0.3
	Reference SPL on all other ranges	Pass	0.3
	2 dB below upper limit of each range	Pass	0.3
	2 dB above lower limit of each range	Pass	0.3
Linearity range for SPL	At reference range , Step 5 dB at 4 kHz	Pass	0.3
Frequency weightings	A	Pass	0.3
	С	Pass	0.3
	Lin	Pass	0.3
Time weightings	Single Burst Fast	Pass	0.3
	Single Burst Slow	Pass	0.3
Peak response	Single 100µs rectangular pulse	Pass	0.3
R.M.S. accuracy	Crest factor of 3	Pass	0.3
Time weighting I	Single burst 5 ms at 2000 Hz	Pass	0.3
	Repeated at frequency of 100 Hz	Pass	0.3
Time averaging	1 ms burst duty factor 1/10 ³ at 4kHz	Pass	0.3
	1 ms burst duty factor 1/10 ⁴ at 4kHz	Pass	0.3
Pulse range	Single burst 10 ms at 4 kHz	Pass	0.4
Sound exposure level	Single burst 10 ms at 4 kHz	Pass	0.4
Overload indication	SPL	Pass	0.3
	Leq	Pass	0.4

2, Acoustic tests

The complete sound level meter was calibrated on the reference range using a B&K 4226 acoustic calibrator with 1000Hz and SPL 94 dB. The sensitivity of the sound level meter was adjusted. The test result at 125 Hz and 8000 Hz are given in below with test status and the estimated uncertainties.

Test:	Subtest	Status	Uncertanity (dB) / Coverage Factor
Acoustic response	Weighting A at 125 Hz	Pass	0.3
	Weighting A at 8000 Hz	Pass	0.5

3, Response to associated sound calibrator

N/A

The uncertainties have been calculated in accordance with the ISO Publication "Guide to the expression of uncertainty in measurement", and gives an interval estimated to have a level of confidence of 95 %. A coverage factor of 2 is assumed unless explicitly stated.

End Calibrated by: Checked by Fung Chi Yip Chan Yuk Yiu Date: 22-Mar-2021 Date: 24-Mar-2021

The standard(s) and equipment used in the calibration are traceable to national or international recognised standards and are calibrated on a schedule to maintain the required accuracy level.

© Soils & Materials Engineering Co., Ltd.

Form No.CARP152-2/Issue 1/Rev.C/01/02/2007



香港新界葵涌永基路22-24號好爸爸創科大廈 Good Ba Ba Hitech Building, Nos. 22-24 Wing Kei Road, Kwai Chung, New Territories, Hong Kong Tel: (852) 2873 6860 Fax: (852) 2555 7533 E-mail: smec@cigismec.com Website: www.cigismec.com



CERTIFICATE OF CALIBRATION

Certificate No.:	20CA1006 03		Page:	1 of	2
Item tested					
Description:	Acoustical Calibr	ator (Class 1)			
Manufacturer:	Rion Co., Ltd.				
Type/Model No.:	NC-74				
Serial/Equipment No.:	34246490 / N.00	4.10			
Adaptors used:	-				
Item submitted by					
Curstomer:	AECOM ASIA CO	O LIMITED			
Address of Customer:	-				
Request No.:	-				
Date of receipt:	06-Oct-2020				
Date of test:	12-Oct-2020				
Reference equipment	used in the cali	bration			
Description:	Model:	Serial No.	Expiry Date:	Tracea	able to:
Lab standard microphone	B&K 4180	2412857	11-May-2021	SCL	
Preamplifier	B&K 2673	2743150	03-Jun-2021	CEPR	EI
Measuring amplifier	B&K 2610	2346941	03-Jun-2021	CEPR	EI
Signal generator	DS 360	33873	19-May-2021	CEPR	EI
Digital multi-meter	34401A	US36087050	19-May-2021	CEPR	EI
Audio analyzer	8903B	GB41300350	18-May-2021	CEPR	EI
Universal counter	53132A	MY40003662	18-May-2021	CEPR	El
Ambient conditions					
.					

Temperature:	22 ± 1 °C
Relative humidity:	55 ± 10 %
Air pressure:	1005 ± 5 hPa

Test specifications

1, The Sound Calibrator has been calibrated in accordance with the requirements as specified in IEC 60942 1997 Annex B and the lab calibration procedure SMTP004-CA-156.

- 2, The calibrator was tested with its axis vertical facing downwards at the specific frequency using insert voltage technique.
- The results are rounded to the nearest 0.01 dB and 0.1 Hz and have not been corrected for variations from a reference pressure of 1013.25 hectoPascals as the maker's information indicates that the instrument is insensitive to pressure changes.

Test results

This is to certify that the sound calibrator conforms to the requirements of annex B of IEC 60942: 1997 for the conditions under which the test was performed. This does not imply that the sound calibrator meets IEC 60942 under any other conditions.

Details of the performed measurements are presented on page 2 of this certificate.

Approved Signatory:

R Feng Jungi

Date: 12-Oct-2020

Company Chop:

Comments: The results reported in this certificate refer to the conditon of the instrument on the date of calibration and carry no implication regarding the long-term stability of the instrument. The results apply to the item as received.

© Soils & Materials Engineering Co., Ltd.

Form No.CARP156-1/Issue 1/Rev.D/01/03/2007



香港新界葵涌永基路22-24號好爸爸創科大廈 Good Ba Ba Hitech Building, Nos. 22-24 Wing Kei Road, Kwai Chung, New Territories, Hong Kong Tel: (852) 2873 6860 Fax: (852) 2555 7533 E-mail: smec@cigismec.com Website: www.cigismec.com



CERTIFICATE OF CALIBRATION

(Continuation Page)

Certificate No.:

20CA1006 03

	1000	1000000	
Page:	2	of	2
raye.	4	01	~

1. Measured Sound Pressure Level

The output Sound Pressure Level in the calibrator head was measured at the setting and frequency shown using a calibrated laboratory standard microphone and insert voltage technique. The results are given in below with the estimated uncertainties.

			(Output level in dB re 20 µPa)
Frequency Shown Hz	Output Sound Pressure Level Setting dB	Measured Output Sound Pressure Level	Estimated Expanded Uncertainty
1000	94.00	94.10	0.10

2, Sound Pressure Level Stability - Short Term Fluctuations

The Short Term Fluctuations was determined by measuring the maximum and minimum of the fast weighted DC output of the B&K 2610 measuring amplifier over a 20 second time interval as required in the standard. The Short Term Fluctuation was found to be:

At 1000 Hz	STF = 0.017 dB
Estimated expanded uncertainty	0.005 dB

3, Actual Output Frequency

The determination of actual output frequency was made using a B&K 4180 microphone together with a B&K 2673 preamplifier connected to a B&K 2610 measuring amplifier. The AC output of the B&K 2610 was taken to an universal counter which was used to determine the frequency averaged over 20 second of operation as required by the standard. The actual output frequency at 1 KHz was:


At 1000 Hz	Actual Frequency = 1002.1 Hz	
Estimated expanded uncertainty	0.1 Hz	Coverage factor k = 2.2

4, Total Noise and Distortion

For the Total Noise and Distortion measurement, the unfiltered AC output of the B&K 2610 measuring amplifier was connected to an Agilent Type 8903 B distortion analyser. The TND result at 1 KHz was:

At 1000 Hz	TND = 1.6%
Estimated expanded uncertainty	0.7 %

The expanded uncertainties have been calculated in accordance with the ISO Publication "Guide to the expression of uncertainty in measurement", and gives an interval estimated to have a level of confidence of 95%. A coverage factor of 2 is assumed unless explicitly stated.



The standard(s) and equipment used in the calibration are traceable to national or international recognised standards and are calibrated on a schedule to maintain the required accuracy level.

© Soils & Materials Engineering Co., Ltd.



香港新界葵涌永基路22-24號好爸爸創科大廈 Good Ba Ba Hitech Building, Nos. 22-24 Wing Kei Road, Kwai Chung, New Territories, Hong Kong Tel: (852) 2873 6860 Fax: (852) 2555 7533 E-mail: smec@cigismec.com Website: www.cigismec.com



CERTIFICATE OF CALIBRATION

Certificate No.:	20CA1019 02-02		Page:	1 of	2
Item tested					
Description:	Acoustical Calibra	tor (Class 1)			
Manufacturer:	B & K				
Type/Model No.:	4231				
Serial/Equipment No.:	3014024 / N004.0	4			
Adaptors used:	-				
Item submitted by	2				
Curstomer:	AECOM ASIA CO	LIMITED			
Address of Customer:	-				
Request No.:	-				
Date of receipt:	19-Oct-2020				
Date of test:	22-Oct-2020				
Reference equipment	used in the calib	oration			
				-	100 Mar 1979
Description:	Model:	Serial No.	Expiry Date:	Trace	able to:
Lab standard microphone	Model: B&K 4180	Serial No. 2341427	Expiry Date: 11-May-2021	Trace SCL	able to:
Lab standard microphone Preamplifier	B&K 4180 B&K 2673			C	
Lab standard microphone Preamplifier Measuring amplifier	B&K 4180 B&K 2673 B&K 2610	2341427 2743150 2346941	11-May-2021 03-Jun-2021 03-Jun-2021	SCL	EI
Lab standard microphone Preamplifier Measuring amplifier Signal generator	B&K 4180 B&K 2673 B&K 2610 DS 360	2341427 2743150 2346941 33873	11-May-2021 03-Jun-2021 03-Jun-2021 19-May-2021	SCL CEPR CEPR CEPR	:EI :EI
Lab standard microphone Preamplifier Measuring amplifier Signal generator Digital multi-meter	B&K 4180 B&K 2673 B&K 2610 DS 360 34401A	2341427 2743150 2346941 33873 US36087050	11-May-2021 03-Jun-2021 03-Jun-2021 19-May-2021 19-May-2021	SCL CEPR CEPR CEPR CEPR	:El :El :El
Lab standard microphone Preamplifier Measuring amplifier Signal generator Digital multi-meter Audio analyzer	B&K 4180 B&K 2673 B&K 2610 DS 360 34401A 8903B	2341427 2743150 2346941 33873 US36087050 GB41300350	11-May-2021 03-Jun-2021 03-Jun-2021 19-May-2021 19-May-2021 18-May-2021	SCL CEPR CEPR CEPR CEPR CEPR	2E1 2E1 2E1 2E1 2E1 2E1
Lab standard microphone Preamplifier Measuring amplifier Signal generator Digital multi-meter Audio analyzer	B&K 4180 B&K 2673 B&K 2610 DS 360 34401A	2341427 2743150 2346941 33873 US36087050	11-May-2021 03-Jun-2021 03-Jun-2021 19-May-2021 19-May-2021	SCL CEPR CEPR CEPR CEPR	2E1 2E1 2E1 2E1 2E1 2E1
Lab standard microphone Preamplifier Measuring amplifier Signal generator Digital multi-meter	B&K 4180 B&K 2673 B&K 2610 DS 360 34401A 8903B	2341427 2743150 2346941 33873 US36087050 GB41300350	11-May-2021 03-Jun-2021 03-Jun-2021 19-May-2021 19-May-2021 18-May-2021	SCL CEPR CEPR CEPR CEPR CEPR	2E1 2E1 2E1 2E1 2E1 2E1
Lab standard microphone Preamplifier Measuring amplifier Signal generator Digital multi-meter Audio analyzer Universal counter	B&K 4180 B&K 2673 B&K 2610 DS 360 34401A 8903B	2341427 2743150 2346941 33873 US36087050 GB41300350	11-May-2021 03-Jun-2021 03-Jun-2021 19-May-2021 19-May-2021 18-May-2021	SCL CEPR CEPR CEPR CEPR CEPR	2E1 2E1 2E1 2E1 2E1 2E1
Lab standard microphone Preamplifier Measuring amplifier Signal generator Digital multi-meter Audio analyzer Universal counter Ambient conditions	B&K 4180 B&K 2673 B&K 2610 DS 360 34401A 8903B 53132A	2341427 2743150 2346941 33873 US36087050 GB41300350	11-May-2021 03-Jun-2021 03-Jun-2021 19-May-2021 19-May-2021 18-May-2021	SCL CEPR CEPR CEPR CEPR CEPR	2E1 2E1 2E1 2E1 2E1 2E1

Test specifications

1, The Sound Calibrator has been calibrated in accordance with the requirements as specified in IEC 60942 1997 Annex B and the lab calibration procedure SMTP004-CA-156.

2, The calibrator was tested with its axis vertical facing downwards at the specific frequency using insert voltage technique.

3, The results are rounded to the nearest 0.01 dB and 0.1 Hz and have not been corrected for variations from a reference pressure of 1013.25 hectoPascals as the maker's information indicates that the instrument is insensitive to pressure changes.

Test results

This is to certify that the sound calibrator conforms to the requirements of annex B of IEC 60942: 1997 for the conditions under which the test was performed. This does not imply that the sound calibrator meets IEC 60942 under any other conditions.

Details of the performed measurements are presented on page 2 of this certificate.

Approved Signatory:

Feng Jungi

23-Oct-2020 Company Chop:

Comments: The results reported in this certificate refer to the conditon of the instrument on the date of calibration and carry no implication regarding the long term stability of the instrument. The results apply to the item as received.

Date:

© Soils & Materials Engineering Co., Ltd.

Form No.CARP156-1/Issue 1/Rev.D/01/03/2007



香港新界葵涌永基路22-24號好爸爸創科大廈 Good Ba Ba Hitech Building, Nos. 22-24 Wing Kei Road, Kwai Chung, New Territories, Hong Kong Tel: (852) 2873 6860 Fax: (852) 2555 7533 E-mail: smec@cigismec.com Website: www.cigismec.com



CERTIFICATE OF CALIBRATION

(Continuation Page)

Certificate No.:

20CA1019 02-02

Page: 2 2

1. Measured Sound Pressure Level

The output Sound Pressure Level in the calibrator head was measured at the setting and frequency shown using a calibrated laboratory standard microphone and insert voltage technique. The results are given in below with the estimated uncertainties.

Frequency	Output Sound Pressure	Measured Output	Estimated Expanded
Shown	Level Setting	Sound Pressure Level	Uncertainty
Hz	dB	dB	dB
1000	94.00	93.98	0.10

Sound Pressure Level Stability - Short Term Fluctuations 2.

The Short Term Fluctuations was determined by measuring the maximum and minimum of the fast weighted DC output of the B&K 2610 measuring amplifier over a 20 second time interval as required in the standard. The Short Term Fluctuation was found to be:

At 1000 Hz	STF = 0.014 dB
Estimated expanded uncertainty	0.005 dB

3, Actual Output Frequency

The determination of actual output frequency was made using a B&K 4180 microphone together with a B&K 2673 preamplifier connected to a B&K 2610 measuring amplifier. The AC output of the B&K 2610 was taken to an universal counter which was used to determine the frequency averaged over 20 second of operation as required by the standard. The actual output frequency at 1 KHz was:

At 1000 Hz	Actual Frequency = 1000.0 Hz	
Estimated expanded uncertainty	0.1 Hz	Coverage factor k = 2.2

4, **Total Noise and Distortion**

For the Total Noise and Distortion measurement, the unfiltered AC output of the B&K 2610 measuring amplifier was connected to an Agilent Type 8903 B distortion analyser. The TND result at 1 KHz was:

At 1000 Hz	TND = 0.5 %
Estimated expanded uncertainty	0.7 %

The expanded uncertainties have been calculated in accordance with the ISO Publication "Guide to the expression of uncertainty in measurement", and gives an interval estimated to have a level of confidence of 95%. A coverage factor of 2 is assumed unless explicitly stated.

	Λ	- End -	/
Calibrated by:	1~~~	Checked by:	alt
	Fung Chi Yip		Feng Junqi
Date:	22-Oct-2020	Date:	23-Oct-2020
	1		

The standard(s) and equipment used in the calibration are traceable to national or international recognised standards and are calibrated on a schedule to maintain the required accuracy level.

© Soils & Materials Engineering Co., Ltd.

APPENDIX F

EM&A Monitoring Schedules

Central Kowloon Route – Kai Tak West Tentative Impact Environmental Monitoring Schedule for September 2021

Sunday	Monday	Tuesday	Wednesday	Thursday	Friday	Saturday
			1-Sep	2-Sep	3-Sep	4-Sep
			24-hour TSP			
			1-hour TSP			
			Noise			
5-Sep	6-Sep	7-Sep	8-Sep	9-Sep	10-Sep	11-Sep
		24-hour TSP				
		1-hour TSP				
		Noise				
12-Sep		14-Sep	15-Sep	16-Sep	17-Sep	
	24-hour TSP					24-hour TSP
	1-hour TSP					1-hour TSP
	Noise					
19-Sep	20-Sep	21-Sep	22-Sep	23-Sep		25-Sep
					24-hour TSP	
					1-hour TSP	
					Noise	
00.0	07.0	00.0	00.0	00.0		
26-Sep	27-Sep	28-Sep	29-Sep	30-Sep		
			24-hour TSP			
			1-hour TSP			
			Noise			

The schedule is subject to change due to unforeseeable circumstances (e.g. adverse weather, etc)

Air Quality Monitoring Station

E-A14a: Block B of Merit Industrial Centre

Noise Monitoring Stations

E-N12a: 19 Hing Yan Street E-N21a: Block B of Merit Industrial Centre

Monitoring Frequency 24-hour TSP: Once every 6 days

Monitoring Frequency

Once per week

1-hour TSP: 3 times every 6 days (as required in case of complaints)

Central Kowloon Route – Kai Tak West Tentative Impact Environmental Monitoring Schedule for October 2021

Sunday	Monday	Tuesday	Wednesday	Thursday	Friday	Saturday
					1-Oct	2-Oct
3-Oct	4-Oct	5-Oct	6-Oct	7-Oct	8-Oct	9-Oct
		24-hour TSP				
		1-hour TSP				
		Noise				
10.01	44.0-1	40.0-1	40.0-1	11.0-1	45.0-4	40.0-1
<u>10-Oct</u>	11-Oct 24-hour TSP	12-Oct	13-Oct	14-Oct	15-Oct	16-Oct 24-hour TSP
	1-hour TSP					1-hour TSP
	Noise					
17-Oct	18-Oct	19-Oct	20-Oct	21-Oct	22-Oct	23-Oct
					24-hour TSP	
					1-hour TSP	
					Noise	
24-Oct	25-Oct	26-Oct	27-Oct	28-Oct	29-Oct	30-Oct
				24-hour TSP		
				1-hour TSP		
				Noise		
31-Oct						
31-001						

The schedule is subject to change due to unforeseeable circumstances (e.g. adverse weather, etc)

Air Quality Monitoring Station

E-A14a: Block B of Merit Industrial Centre

Noise Monitoring Stations

E-N12a: 19 Hing Yan Street E-N21a: Block B of Merit Industrial Centre

Monitoring Frequency

Monitoring Frequency Once per week

24-hour TSP: Once every 6 days1-hour TSP: 3 times every 6 days (as required in case of complaints)

APPENDIX G

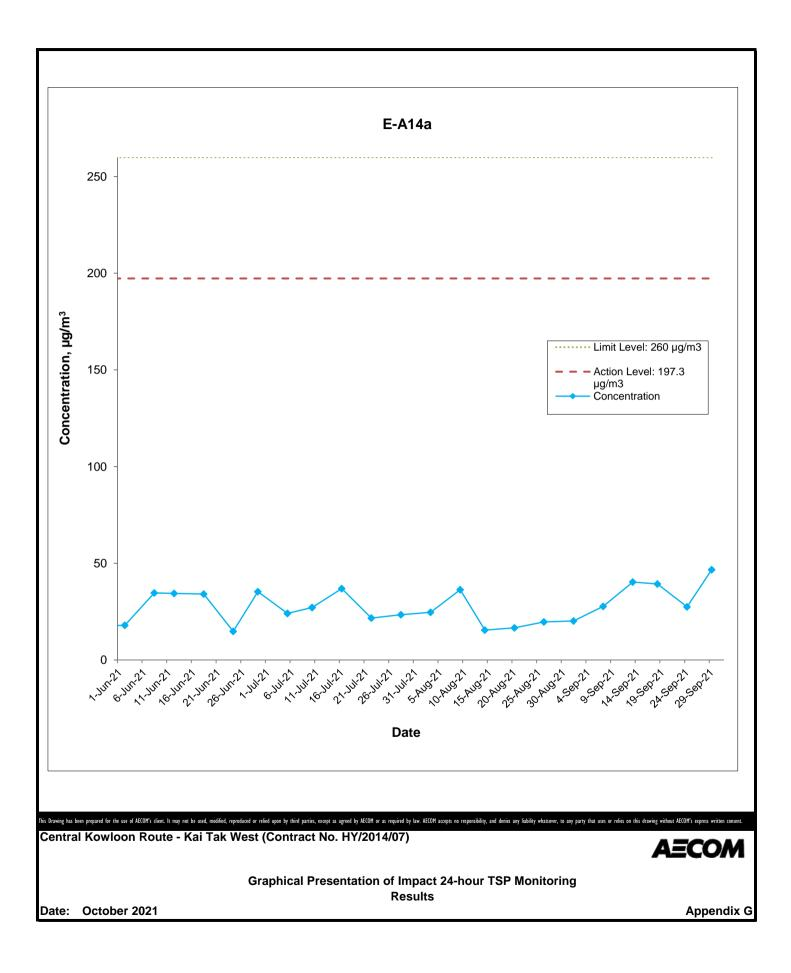
Air Quality Monitoring Results and their Graphical Presentations

Appendix G Air Quality Monitoring Results

24-hour TSP Monitoring Results at Station E-A14a (Block B, Merit Industrial Centre)

	Weather	Air	Atmospheric	Flow R	ate (m ³ /min.)	Av. flow	Total vol.	Filter W	/eight (g)	Particulate	Elaps	e Time	Sampling	Conc.
Date	Condition	Temp. (°C)	Pressure (hPa)	Initial	Final	(m³/min)	(m ³)	Initial	Final	weight(g)	Initial	Final	Time(hrs.)	(µg/m³)
1-Sep-21	Sunny	29.4	998.5	1.34	1.34	1.34	1925.3	2.6858	2.7246	0.0388	11658.34	11682.34	24.00	20.2
7-Sep-21	Sunny	28.8	1001.3	1.34	1.34	1.34	1925.3	2.6847	2.7381	0.0534	11682.34	11706.34	24.00	27.7
13-Sep-21	Fine	28.6	1006.2	1.34	1.34	1.34	1925.3	2.6778	2.7554	0.0776	11706.34	11730.34	24.00	40.3
18-Sep-21	Sunny	30.2	1011.1	1.34	1.34	1.34	1925.3	2.6740	2.7497	0.0757	11730.34	11754.34	24.00	39.3
24-Sep-21	Fine	29.4	1013.6	1.34	1.34	1.34	1925.3	2.6675	2.7203	0.0528	11754.34	11778.34	24.00	27.4
29-Sep-21	Sunny	29.7	1008.3	1.34	1.34	1.34	1925.3	2.6621	2.7519	0.0898	11778.34	11802.34	24.00	46.6
													Average	33.6
													Minimum	20.2

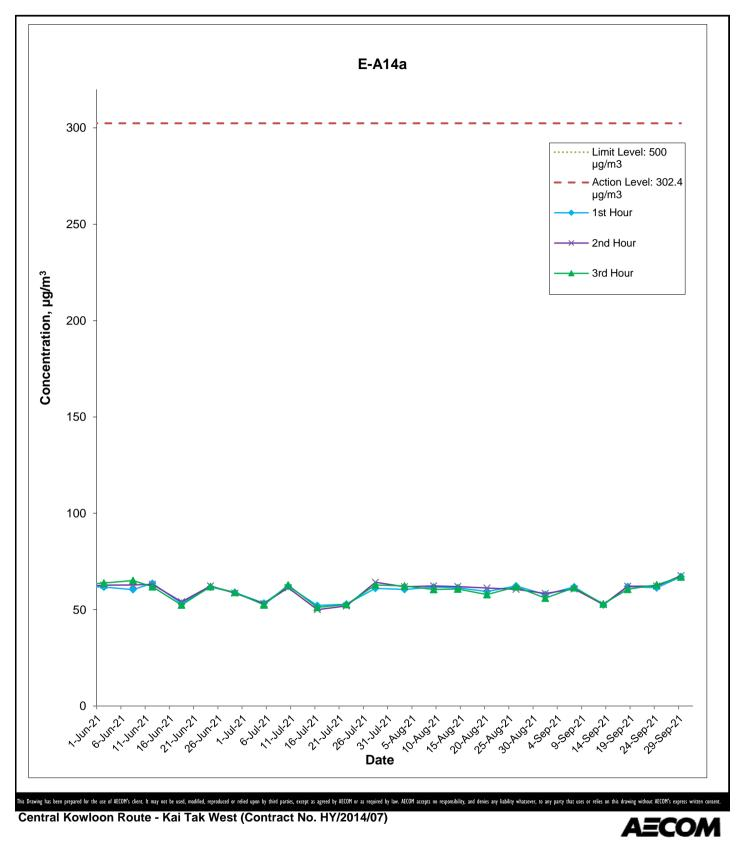
Maximum 46.6



Appendix G Air Quality Monitoring Results

1-hour TSP Monitoring Results at Station E-A14a (Block B, Merit Industrial Centre)

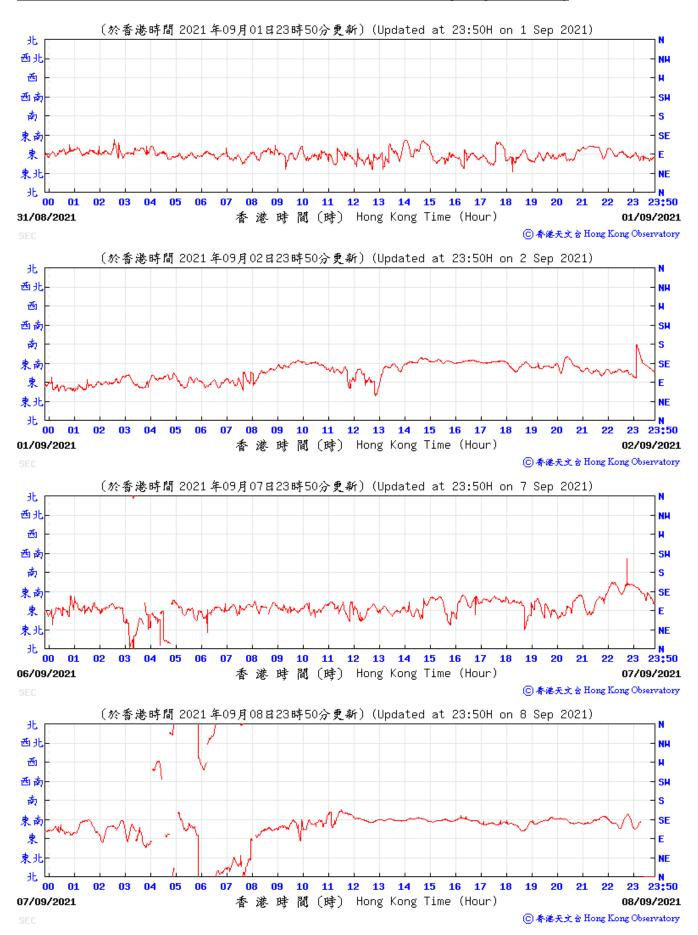
	Start		1st Hour	2nd Hour	3rd Hour
	Time	Weather	Conc.	Conc.	Conc.
Date	(hh:mm)	Condition	(µg/m³)	(µg/m³)	(µg/m³)
1-Sep-21	10:25	Sunny	57.8	58.4	56.0
7-Sep-21	10:20	Sunny	61.8	60.7	61.4
13-Sep-21	15:05	Fine	52.4	52.7	53.0
18-Sep-21	13:40	Sunny	62.0	62.1	60.6
24-Sep-21	10:55	Rainy	61.3	62.2	62.9
29-Sep-21	9:52	Sunny	67.1	67.6	67.0
				Average	60.4
				Min	52.4
				Max	67.6



Graphical Presentation of Impact 1-hour TSP Monitoring Results

Date: October 2021

Appendix G

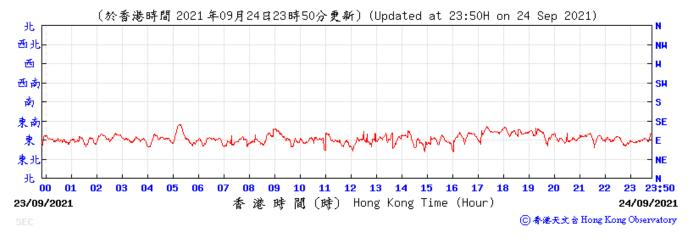


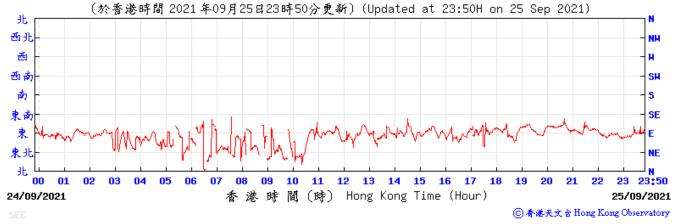


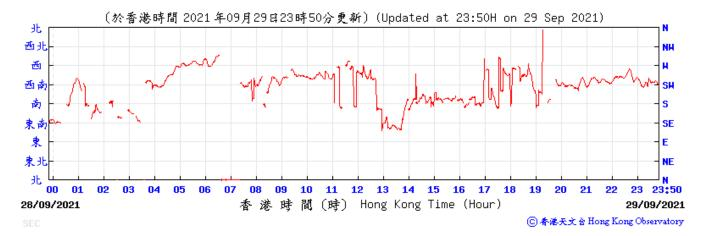






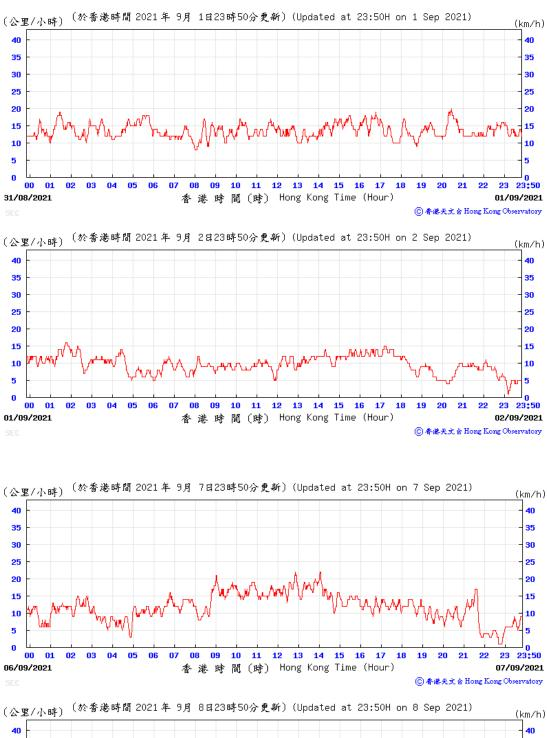


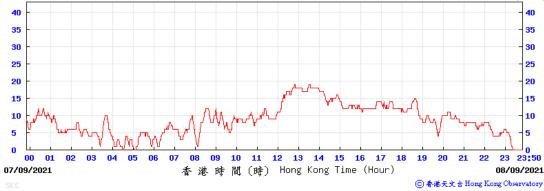


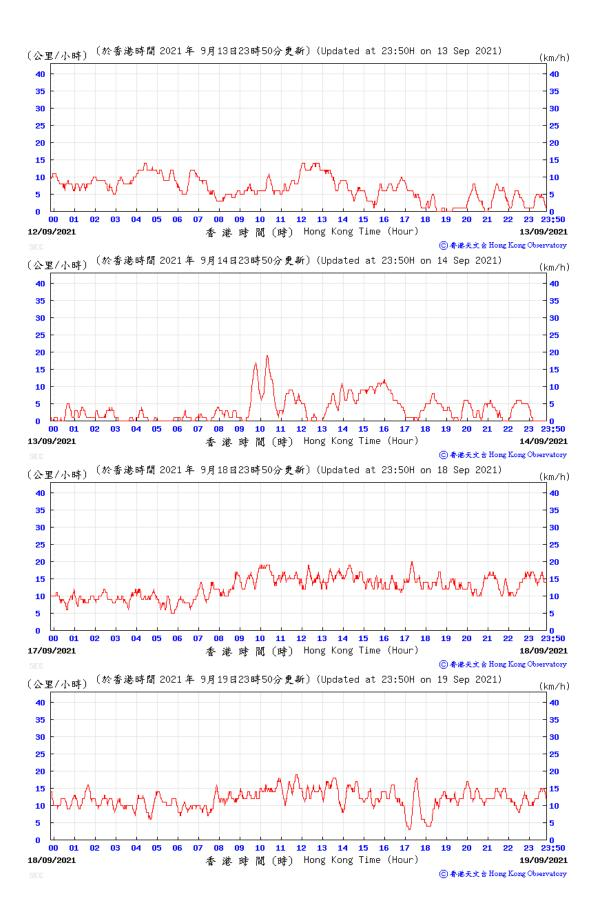


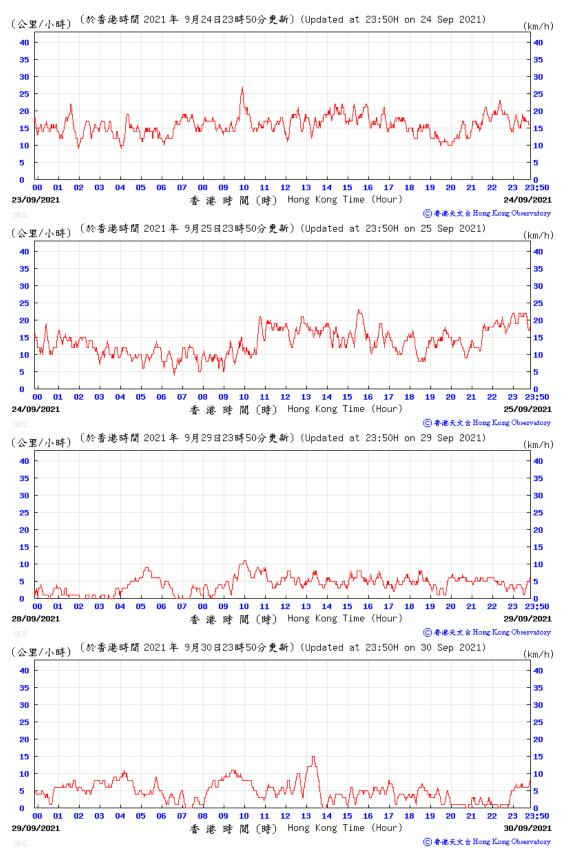


Data of Wind Speed Extracted from Kai Tak Wind Station of the Hong Kong Observatory









APPENDIX H

Noise Monitoring Results and their Graphical Presentations

Appendix H Regular Construction Noise Monitoring Results

Date	Weather	Nois	e Level for	[.] 30-min, d	B(A) ⁺	Limit Level,	Exceedance	
Buio	Condition	Time	L90	L10	Leq	dB(A)	(Y/N)	
1-Sep-21	Sunny	11:15	64.0	68.2	66.1	75	Ν	
7-Sep-21	Sunny	13:25	63.2	67.1	65.3	75	Ν	
13-Sep-21	Fine	14:00	61.4	64.1	63.2	75	Ν	
24-Sep-21	Rainy	11:25	67.9	73.5	71.8	75	Ν	
29-Sep-21	Sunny	13:33	63.0	70.2	66.9	75	Ν	

Daytime Noise Monitoring Results at Station E-N12a (19 Hing Yan Street)

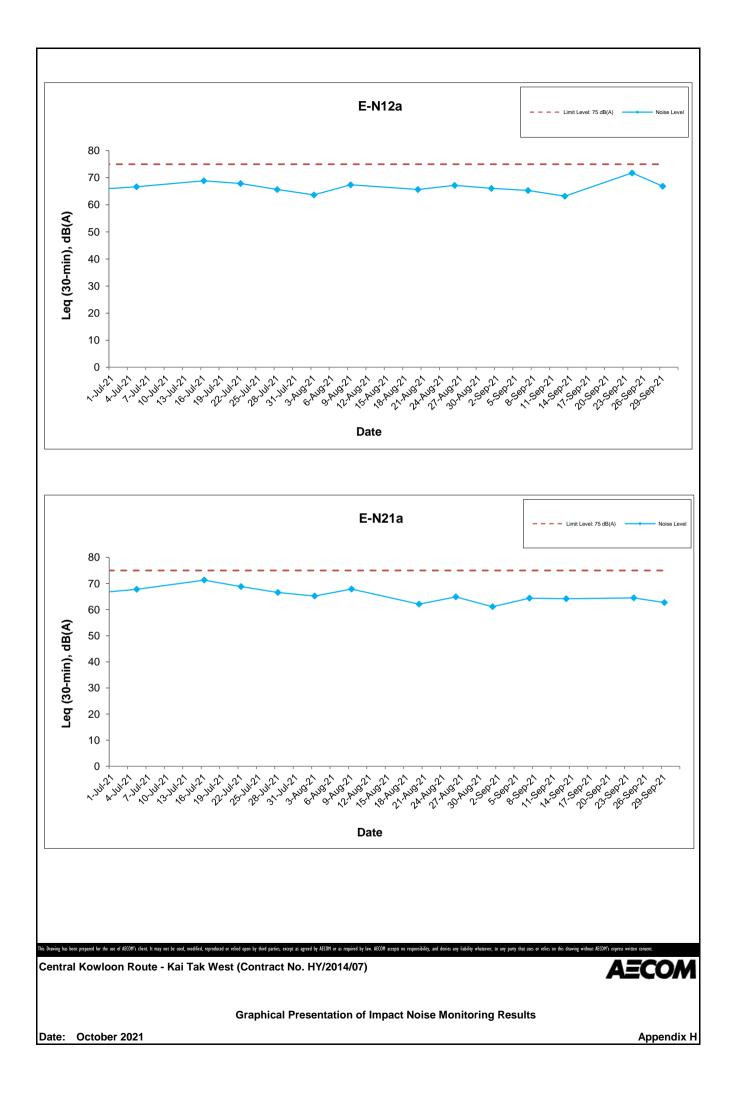
Daytime Noise Monitoring Results at Station E-N21a (Block B of Merit Industrial Centre)

Weather		Nois	e Level for	[.] 30-min, d	Limit Level,	Exceedance		
Date	Condition	Time	L90	L10	Leq	dB(A)	(Y/N)	
1-Sep-21	Sunny	10:25	60.3	62.4	61.1	75	Ν	
7-Sep-21	Sunny	14:15	62.0	66.1	64.4	75	Ν	
13-Sep-21	Fine	15:00	63.9	65.5	64.2	75	Ν	
24-Sep-21	Rainy	10:50	62.1	65.9	64.5	75	Ν	
29-Sep-21	Sunny	14:29	60.4	64.0	62.7	75	Ν	

⁺ - Façade measurement.

- A correction of +3dB(A) was made to the free field measurement.

* - Limit Level of 70dB(A) applies to education institutes while 65dB(A) applies during school examination



APPENDIX I

Event and Action Plan

Event / Action Plan for Construction Dust Monitoring

EVENT		ACT	ΓΙΟΝ		
EVENT	ET	IEC	ER	Contractor	
ACTION LEVEL					
Exceedance for one sample	 Inform the Contractor, IEC and ER; Discuss with the Contractor and IEC on the remedial measures required; Repeat measurement to confirm findings; Increase monitoring frequency 	 Check monitoring data submitted by the ET; Check Contractor's working method; Review and advise the ET and ER on the effectiveness of the proposed remedial measures. 	 Confirm receipt of notification of exceedance in writing. 	 Identify source(s), investigate the causes of exceedance and propose remedial measures; Implement remedial measures; Amend working methods agreed with the ER as appropriate. 	
Exceedance for two or more consecutive samples	 Inform the Contractor, IEC and ER; Discuss with the ER, IEC and Contractor on the remedial measures required; Repeat measurements to confirm findings; Increase monitoring frequency to daily; If exceedance continues, arrange meeting with the IEC, ER and Contractor; If exceedance stops, cease additional monitoring. 	 Check monitoring data submitted by the ET; Check Contractor's working method; Review and advise the ET and ER on the effectiveness of the proposed remedial measures. 	 Confirm receipt of notification of exceedance in writing; Review and agree on the remedial measures proposed by the Contractor; Supervise Implementation of remedial measures. 	 Identify source and investigate the causes of exceedance; Submit proposals for remedial measures to the ER with a copy to ET and IEC within three working days of notification; Implement the agreed proposals; Amend proposal as appropriate. 	

		ACT	ΓΙΟΝ		
EVENT	ET	IEC	ER	Contractor	
LIMIT LEVEL		·	·		
Exceedance for one sample	 Inform the Contractor, IEC, EPD and ER; Repeat measurement to confirm findings; Increase monitoring frequency to daily; Discuss with the ER, IEC and contractor on the remedial measures and assess the effectiveness. 	 Check monitoring data submitted by the ET; Check the Contractor's working method; Discuss with the ET, ER and Contractor on possible remedial measures; Review and advise the ER and ET on the effectiveness of Contractor's remedial measures. 	 Confirm receipt of notification of exceedance in writing; Review and agree on the remedial measures proposed by the Contractor; Supervise implementation of remedial measures. 	 Identify source(s) and investigate the causes of exceedance; Take immediate action to avoid further exceedance; Submit proposals for remedial measures to ER with a copy to ET and IEC within three working days of notification; Implement the agreed proposals; Amend proposal if appropriate. 	
Exceedance for two or more consecutive samples	 Notify Contractor, IEC, EPD and ER; Repeat measurement to confirm findings; Increase monitoring frequency to daily; Carry out analysis of the Contractor's working procedures with the ER to determine possible mitigation to be implemented; Arrange meeting with the IEC and ER to discuss the remedial measures to be taken; Review the effectiveness of the Contractor's remedial measures and keep IEC, EPD and ER informed of the results; If exceedance stops, cease additional monitoring. 	 Check monitoring data submitted by the ET; Check the Contractor's working method; Discuss with ET, ER, and Contractor on the potential remedial measures; Review and advise the ER and ET on the effectiveness of Contractor's remedial measures. 	 Confirm receipt of notification of exceedance in writing; In consultation with the ET and IEC, agree with the Contractor on the remedial measures to be implemented; Supervise the implementation of remedial measures; If exceedance continues, consider what portion of the work is responsible and instruct the Contractor to stop that portion of work until the exceedance is abated. 	 Identify source(s) and investigate the causes of exceedance; Take immediate action to avoid further exceedance; Submit proposals for remedial measures to the ER with a copy to the IEC and ET within three working days of notification; Implement the agreed proposals; Revise and resubmit proposals if problem still not under control; Stop the relevant portion of works as determined by the ER until the exceedance is abated. 	

Event and Action Plan for Construction Noise Monitoring

EVENT		ACTION													
	ET	IEC	ER	Contractor											
Exceedance of Action Level	 Notify the Contractor, IEC and ER; Discuss with the ER, IEC and Contractor on the remedial measures required; and Increase monitoring frequency to check mitigation effectiveness. 	 Review the investigation results submitted by the contractor; and Review and advise the ET and ER on the effectiveness of the remedial measures proposed by the Contractor. 	 Confirm receipt of notification of complaint in writing; Review and agree on the remedial measures proposed by the Contractor; and Supervise implementation of remedial measures. 	 Investigate the complaint and propose remedial measures; Report the results of investigation to the IEC, ET and ER; Submit noise mitigation proposals to the ER with copy to the IEC and ET within 3 working days of notification; and Implement noise mitigation proposals. 											
Exceedance of Limit Level	 Notify the Contractor, IEC, EPD and ER; Repeat measurement to confirm findings; Increase monitoring frequency; Carry out analysis of Contractor's working procedures to determine possible mitigation to be implemented; Arrange meeting with the IEC and ER to discuss the remedial measures to be taken; Inform IEC, ER and EPD the causes and actions taken for the exceedances; Review the effectiveness of Contractor's remedial measures and keep IEC, EPD and ER informed of the results; and If exceedance stops, cease additional monitoring. 	 Check monitoring data submitted by the ET; Check the Contractor's working method; Discuss with the ER, ET and Contractor on the potential remedial measures; and Review and advise the ET and ER on the effectiveness of the remedial measures proposed by the Contractor. 	 Confirm receipt of notification of exceedance in writing; In consultation with the ET and IEC, agree with the Contractor on the remedial measures to be implemented; Supervise the implementation of remedial measures; and If exceedance continues, consider what portion of the work is responsible and instruct the Contractor to stop that portion of work until the exceedance is abated. 	 Identify source and investigate the causes of exceedance; Take immediate action to avoid further exceedance; Submit proposals for remedial measures to the ER with copy to the IEC and ET within 3 working days of notification; Implement the agreed proposals; Revise and resubmit proposals if problem still not under control; and Stop the relevant portion of works as determined by the ER until the exceedance is abated. 											

Event and Action Plan for Continuous Noise Monitoring

		ACTI	ON	
EVENT	ET	IEC	ER	CONTRACTOR
Action/Limit Level	 Identify source ; Repeat measurement. If two consecutive measurements exceed Action/Limit Level, the exceedance is then confirmed; If exceedance is confirmed, notify IEC, ER and Contractor; Investigate the cause of exceedance and ckeck Contractor's working procedures to determine possible mitigation to be implemented; Discuss jointly with the IEC, ER and Contractor and formulate remedial measures; and Assess effectiveness of Contractor's remedial actions and keep IEC and ER informed of the results. 	 Check monitoring data submitted by the Works Contract 1123 ET; Check the Contractor's working method; Discuss with the ER, Works Contract 1123 ET and Contractor on the potential remedial measures; and Review and advise the Works Contract 1123 ET and ER on the effectiveness of the remedial measures proposed by the Contractor. 	 Confirm receipt of notification of exceedance in writing; In consultation with the Works Contract 1123 ET and IEC, agree with the Contractor on the remedial measures to be implemented; Ensure the proper implementation of remedial measures; and If exceedance continues, consider what portion of the work is responsible and instruct the Contractor to stop that portion of work until the exceedance is abated. 	 Identify source with the Works Contract 1123 ET; If exceedance is confirmed, investigation the cause of exceedance and take immediate action to avoid further exceedance; Submit proposals for remedial measures to the ER with copy to the IEC and ET of notification; Implement the agreed proposals; Liaise with ER to optimize the effectiveness of the agreed mitigation; Revise and resubmit proposals if problem still not under control; and Stop the relevant portion of works as determined by the ER until the exceedance is abated.

APPENDIX J

Cumulative Statistics on Complaints, Notification of Summons and Successful Prosecutions

Appendix J

Cumulative Statistics on Complaints, Notification of Summons and Successful Prosecutions

	Date received	Subject	Status	Total no. received	Total no. received since
				in this	project
				month	commencement
-	18 September	Environmental Complaint No:			
Environmental	2021 (Referred	EC-041- CKRKTW20210918_01_C084	Closed	3	43
complaints (1)	2021 (Referred by the Contractor on 20 September 2021)	 EC-041- CKRKTW20210918_01_C084 Details of Complaint Complaint (Ref.: CKRKTW20210918_01_C084) was received by CKR – KTW Project Team on Reptember 2021 and referred by Gammon Construction Limited on 20 September 2021. The complaint related to the noise, air (dust) and air (odor) concerns as follows: 18 September 2021 Construction Noise— The Complainant complained that the piling machine at Ma Tau Kok site had caused serious noise problems. He reminded the Contractor to take necessary environmental measures to minimize the noise nuisance. Air (Dust) – The Complainant said that there was severe dust problem at the Ma Tau Kok site. He also observed that there was no watering on 18 September 2021 to prevent dust emission. Also, he reminded the team that site-watering should be conducted regularly. 20 September 2021 Air (Odor) – The Complainant further supplemented that he smelled a strong diesel odor at Ma Tau Kok Site around 08:00 for 30 minutes. Follow up investigation was requested. Details of Investigation and findings Construction Noise According to the information on the complaint, the noise problem came from the construction works during the daytime of 18 September 2021 (Saturday). Therefore, the construction works conducted on 18 September 2021 will be investigated. As reported by the Contractor, the construction activities conducted during the daytime on 18 September 2021 are as follows: Construction activities on 18 September 2021 are as follows: Construction activities on 18 September 2021 are as follows: Construction activities on 18 September 2021 are as follows: Constructi	Ciuseu		

Date received	Subject	Status	Total no.	Total no.
			received	received since
			in this	project
			month	commencement
	- As observed by ET's in-situ observation during the monitoring at the EM&A stations on 13 and 24 September 2021, the detectable noise sources mostly came from traffic noise from To Kwa Wan Road and noise from the Kowloon Bay and Ma Tau Kok work area was also intermittently heard at E-N12a and E-N21a.			
	 For the additional monitoring stations at the first and second refuge floors of Grand Waterfront, construction noise mainly from pipe piling, king post installation and grouting was observed on 13 and 24 September 2021. 			
	 Air (Dust) The Contractor reported that mitigation measures including regular water spraying for dry haul road and wheel washing had been conducted to prevent dust emission 			
	- To monitor the air quality impact from the construction works, regular EM&A monitoring and additional environmental monitoring at Grand Waterfront were conducted on 18 and 24 September 2021			
	 No non-compliance was recorded based on the monitoring data of air quality at the EM&A station and additional monitoring station at Grand Waterfront. 			
	 To conclude, no non-compliance was recorded and proper mitigation measure to prevent dust emission had already conducted by the Contractor for dust suppression. 			
	 Air (Odor) Regarding the diesel smell issue, the Contractor reported that Ultra-low Sulphur Diesel (ULSD) was adopted and conducted a random sampling at Ma Tau Kok on 7 September 2021. 			
	 Moreover, crawler cranes, generators and air compressors at Ma Tau Kok have obtained approved NRMM (Non-road mobile machinery) label for improving air quality. 			
	Recommendations:			
	 Construction Noise Ensure all construction activities to be carried in compliance with the requirements of the Environmental Impact Assessment Ordinance (EIAO) and Noise Control Ordinance (NCO) (Cap. 400). Suggest reconsidering the time period of the construction to minimize the nuisance to the public Air (Dust and Odor) Ensure that sufficient water spraying is provided for all dusty activities and haul road Cover all stockpiles of dusty material with impervious sheetings; Reschedule works to minimize nuisance to the public; and Keep communication channels available and 			
	maintain the relationships with the nearby stakeholders.			

	Date received	Subject	Status	Total no.	Total no.				
				received	received since				
				in this	project				
				month	commencement				
Environmental	17& 18 September 2021	Environmental Complaint No: EC-042- CKRKTW20210917_01_C083	Closed						
complaints (2)	(Referred by the Contractor on 21	Details of Complaint							
	September 2021)	Complaint (ref.: CKRKTW20210917_01_C083) was received by CKR – KTW Project Team on 17 and 18 September 2021 and referred by Gammon Construction Limited on 21 September 2021. The complaint related to the noise concern was detailed as follows:							
		- Construction activities at the site near Grand Waterfront caused noise nuisance at 10:42 on Saturday (18 September 2021).							
		Details of Investigation and findings							
		According to the information on the complaint, the noise problem came from the construction works of Stage 2 Underwater Tunnel during the daytime of 17 and 18 September 2021 (Friday and Saturday). Therefore, the construction works conducted on Stage 2 Underwater Tunnel on 17 and 18 September will be investigated.							
		As reported by the Contractor, the construction activities conducted at Stage 2 Underwater Tunnel during the daytime on 17 and 18 September 2021 are as follows:							
		Construction activities on 17 and 18 September 2021 Daytime (in specific hours - from 17:25 to 18:15 on 17 September 2021(Friday) and from 8:35 – 9:28 on 18 September 2021 (Saturday))							
		 Clutch pipe piling installation (Percussive Piling was conducted) Sheet pipe installation 							
		A valid Construction Noise Permit for the Carrying Out of Percussive Piling (CNP no.: PP-RE0027-21) had been granted from EPD to cover the operation time of percussive piling method and type during specific hours (Any day not being a general holiday: 08:30-09:30, 12:00-14:00 and 16:30-18:30) by different groups and conditions.							
		Based on the condition imposed on the use of percussive piling method and pile type, it shall only be operated during the hour shown below:							
		Group Piling method and pile type No. of units Group A ⁺ Drop hammer driving steel pile <u>OR</u> One Hydraulic hammer (single acting) driving steel pile <u>OR</u> One Hydraulic hammer (single acting) driving steel sheet pile One							
		Group B 1 Hydraulic hammer (single acting) driving steel pile <u>OR</u> Hydraulic hammer (single acting) driving steel sheet pile Two Days and hours:							
		Any day not being a general holiday: 0830 hours to 0930 hours <u>And</u> 1200 hours to 1400 hours <u>And</u> 1630 hours to 1830 hours Remark:							
		1.Only one group of the piling method and pile type shall be used operate at any time.							
		As reported by the Contractor, percussive piling with one drop hammer driving steel pipe was used from 17:25 to 18:15 on 17 September 2021 (Friday) and from 8:35 – 9:28 on 18 September 2021 (Saturday). Therefore, the percussive piling method, pile type and							

	Date received	Subject	Status	Total no.	Total no.
				received	received since
				in this	project
				month	commencement
		time conducted were complied with the CNP.			
		Moreover, to minimize the noise nuisance, acoustic sheet barrier was erected for the powerpacks and generators on the marine platform.			
		Besides, based on the EM&A monitoring schedule and the additional environmental monitoring at Grand Waterfront in September 2021, noise monitoring was conducted at EM&A stations and additional monitoring stations at Grand Waterfront on 13 and 24 September 2021. All readings were recorded under the criteria stipulated in EIAO-TM. No Limit Level exceedance was recorded.			
		Recommendations:			
		 The following recommendation are suggested: Ensure all construction activities to be carried in compliance with the requirements of Noise Control Ordinance (Cap. 400). Closely communicate with the operation team to draw their attention on the Noise Control Ordinance and continue to strictly follow with all terms and conditions of a valid CNP. Continue to implement the in-house specific hours permit-to-work system to monitor the noise control compliance of works conducted during specific hours. Review effectiveness of mitigation measures for noise at the site. The mitigation measures of noise should be reviewed each day before the commencement of and during construction. 			
Environmental	29 September 2021 (Referred	Environmental Complaint No: EC-043-CKRKTW20211005_01_C085	Under		
complaints (3)	by the Contractor on 5 October	Details of Complaint	investigation		
	2021)	A complaint referred from EPD (EPD ref.: K10/RE/00023313-21) was received by Gammon	and will be		
		Construction Limited on 5 October 2021. The details of the complaint regarding water guality were described	provided in		
		as follows:	subsequent		
		 Date of Complaint received: 29 September 2021 Complaint of polluting effluent discharged to the 	Monthly		
		sea from construction site at the waterfront near Kowloon City Ferry Pier.	EM&A		
		 Please ensure the work fulfill the relevant environmental legislations and their subsidiary regulations. Please take necessary environmental measures to minimize the environmental nuisance arising from the construction site. 	Report		
Notification of				0	0
summons		-		0	0
Successful				0	0
prosecutions				0	0

APPENDIX K

Monthly Summary Waste Flow Table

Appendix K Monthly Summary Waste Flow Table

Monthly Summary Waste Flow Table for 2021

		Actual Quantities of Inert C&D Materials Generated Monthly (Note 1)															Actual Quantities of Contaminated Soil Monthly	Quantities of Actual Quantities of Land-based Contaminated Sediment Monthly			Actual Quantities of Marine-based sediment Monthly			
			Generated				Disp	osed			Reused			Recycled		Disp	osed	Reused	Reused	Disp	osed		Disposed	
Month	Fill Material	Arti	ficial Mate	rial	Total	Disposed	Disposed	Disposed	Total	Reused in	Reused in	Total		Paper/			General		Reused in the Contract	Disposed at Si	Designated	Dispose	ed at Designa	ted Site
	Soil and Rock	Broken Concrete	Asphalt	Building Derbis	Quantity Generated	as Public Fills at TKO137	as Public Fills at TM38	as Public Fills at CWPFBP	Quantity Disposal	the Contract	Other Projects	Quantity Reused	Metals	cardboard packaging (Note 3)	Plastics	Chemical Waste	Refuse (Note 2)	Reused in the Contract	Type 1 (Cat. L)	Type 1 (Cat. M _p)	Type 2 (Cat. M _f , Cat. H)	Type 1 (Cat. L, Cat. M _p)	Type 2 (Cat. M _f , Cat. H, Cat. H₀)	Type 3 (Cat. H _f)
Unit	('000m ³)	('000m ³)	('000m ³)	('000m ³)	('000m ³)	('000m ³)	('000m ³)	('000m ³)	('000m ³)	('000m ³)	('000m ³)	('000m ³)	('000Kg)	('000Kg)	('000Kg)	('000L)	('000Kg)	('000m ³)	('000m ³)	('000m ³)	('000m ³)	('000m ³)	('000m ³)	('000m ³)
Jan	1.162	0.046	0.000	0.000	1.209	0.059	0.000	0.000	0.059	0.390	0.761	1.150	381.140	0.135	0.006	0.000	133.890	0.000	0.000	0.000	0.000	0.000	0.000	0.000
Feb	1.702	0.000	0.000	0.000	1.702	0.225	0.000	0.000	0.225	0.775	0.702	1.477	136.100	0.222	0.009	1.200	134.900	0.000	0.000	0.000	0.000	0.000	0.000	0.000
Mar	3.213	0.000	0.015	0.000	3.227	0.593	0.000	0.000	0.593	1.946	0.689	2.635	242.140	0.000	0.000	0.000	184.030	0.000	0.000	0.000	0.000	0.000	0.000	0.000
Apr	3.366	0.008	0.030	0.000	3.403	0.312	0.000	0.000	0.312	2.283	0.809	3.091	487.190	0.131	0.000	0.000	153.160	0.000	0.000	0.000	0.000	0.000	0.000	0.000
May	0.329	0.000	0.000	0.004	0.333	0.333	0.000	0.000	0.333	0.000	0.000	0.000	400.090	0.109	0.000	0.000	88.810	0.000	0.000	0.000	0.000	0.000	0.000	0.000
Jun	4.649	0.000	0.000	0.000	4.649	0.477	0.000	0.000	0.477	4.172	0.000	4.172	384.630	0.000	0.003	0.000	110.830	0.000	0.000	0.000	0.000	0.000	0.000	0.000
SUB-TOTAL	14.421	0.054	0.045	0.004	14.523	1.998	0.000	0.000	1.998	9.565	2.960	12.525	2031.290	0.597	0.018	1.200	805.620	0.000	0.000	0.000	0.000	0.000	0.000	0.000
Jul	9.676	0.000	0.000	0.000	9.676	0.236	0.000	0.000	0.236	9.440	0.000	9.440	333.690	0.153	0.000	0.000	158.440	0.000	0.000	0.000	0.000	0.000	0.000	0.000
Aug	3.570	0.000	0.000	0.000	3.570	0.497	0.000	0.000	0.497	3.073	0.000	3.073	0.000	0.004	0.001	0.000	164.680	0.000	0.000	0.000	0.000	0.000	0.000	0.000
Sep	3.880	0.000	0.000	0.000	3.880	0.382	0.000	0.000	0.382	3.498	0.000	3.498	0.000	0.000	0.000	0.000	148.830	0.000	0.000	0.000	0.000	0.000	0.000	0.000
Oct																								
Nov																								
Dec																								
TOTAL in 2018	6.289	0.462	0.408	0.121	7.282	0.000	6.010	0.000	6.010	0.000	1.272	1.272	94.284	0.120	0.017	6.600	283.760	0.000	0.000	0.000	0.000	0.000	2.417	0.000
TOTAL in 2019	187.465	0.023	3.686	0.000	191.174	0.000	3.801	0.000	3.801	27.868	159.505	187.373	275.583	1.888	1.259	11.600	436.940	0.000	0.000	0.000	0.000	0.000	13.455	4.977
TOTAL in 2020	399.319	0.383	0.373	0.000	400.074	201.815	34.454	0.000	236.270	3.315	160.490	163.805	1172.550	1.566	0.000	2.600	756.840	0.000	0.000	0.000	0.000	25.906	29.083	1.097
TOTAL in 2021	31.547	0.054	0.045	0.004	31.650	3.114	0.000	0.000	3.114	25.576	2.960	28.536	2364.980	0.753	0.019	1.200	1277.570	0.000	0.000	0.000	0.000	0.000	0.000	0.000
CUMULATIVE TOTAL	624.620	0.922	4.512	0.125	630.180	204.929	44.265	0.000	249.195	56.759	324.227	380.985	3907.397	4.327	1.295	22.000	2755.110	0.000	0.000	0.000	0.000	25.906	44.955	6.074

Notes:

1. Assume the density of fill is 2 ton/m³.

2. Refuse disposed to NENT landfill.

APPENDIX L

Shatin to Central Link (Hung Hom – Admiralty Section) Kai Tak Barging Facility under FEP-01/436/2012/F Monthly EM&A Report for September 2021



Shatin to Central Link (Hung Hom – Admiralty Section)

Kai Tak Barging Facility under FEP-01/436/2012/F

Monthly EM&A Report for September 2021

[October 2021]

	Name	Signature
Prepared & Checked:	Barry Ho	tr
Reviewed, Approved & Certified:	Y T Tang	agetting

Version: 0

Date: 12 October 2021

Disclaimer

This Environmental Monitoring and Audit Report is prepared for Gammon Construction Limited and is given for its sole benefit in relation to and pursuant to Kai Tak Barging Facility under FEP-01/436/2012/F and may not be disclosed to, quoted to or relied upon by any person other than Gammon Construction Limited without our prior written consent. No person (other than Gammon Construction Limited into whose possession a copy of this report comes may rely on this plan without our express written consent and Gammon Construction Limited may not rely on it for any purpose other than as described above.

AECOM Asia Co. Ltd. 12/F, Grand Central Plaza, Tower 2, 138 Shatin Rural Committee Road, Shatin, NT, Hong Kong Tel: (852) 3922 9000 Fax: (852) 2317 7609 www.aecom.com

Table of Contents

EXECU	TIVE SUMMARY
1	INTRODUCTION
1.1 1.2	Purpose of the Report5 Report Structure5
2	PROJECT INFORMATION
2.1 2.2 2.3 2.4 2.5	Background 6 Site Description 6 Construction Programme and Activities 7 Project Organization 8 Status of Environmental Licences, Notification and Permits 9
3	ENVIRONMENTAL MONITORING REQUIREMENTS
3.1	Landscape and Visual10
4	IMPLEMENTATION STATUS OF ENVIRONMENTAL MITIGATION MEASURES10
5	MONITORING RESULTS
5.1	Waste Management10
6	ENVIRONMENTAL SITE INSPECTION AND AUDIT12
7	ENVIRONMENTAL NON-CONFORMANCE13
7.1 7.2 7.3	Summary of Environmental Non-Compliance13 Summary of Environmental Complaints13 Summary of Environmental Summon and Successful Prosecutions14
8	FUTURE KEY ISSUES14
8.1 8.2	Construction Programme for the Next Three Months
9	CONCLUSIONS AND RECOMMENDATIONS
9.1 9.2	Conclusions15 Recommendations15

List of Tables

Table 2.1	Construction Activities in the reporting month	7
Table 2.2	Contact Information of Key Personnel	
Table 2.3	Status of Environmental Licenses, Notifications and Permits	9
Table 4.1	Status of Required Submission under Environmental Permit	10
Table 6.1	Observations and Recommendations of Site Audit	12
Table 6.2	Reminders and Recommendations of Site Audit	13
Table 8.1	Construction Activities in the coming three months	14

List of Figures

Figure 1.1 Site Layout Plan

List of Appendices

Annex A Annex B	Project Organization Structure Implementation Schedule of Environmental Mitigation Measures
Annex C	Cumulative Statistics on Complaints, Notification of Summons and Successful Prosecutions
Annex D	Monthly Summary Waste Flow Table

EXECUTIVE SUMMARY

Shatin to Central Link (Hung Hom – Admiralty Section) – Kai Tak Barging Facility (hereafter called "the Project") covers part of the usage of the Kai Tak Barging Facility.

The Project comprises the follow works:

• Barging Facility usage.

The EM&A programme commenced on 1 January 2021.

This is the eighth monthly EM&A Report presenting the EM&A works carried out during the period between 1 and 30 September 2021. As informed by the Contractor, major activities in the reporting period were:

Locations	Site Activities		
Barging Facility of Kai Tak West	Barging Point Operation (Spoil Disposal)		
Barging Facility of Central Tunnel	Handling and Disposal of C&D materials		
Barging Facility of Sports Park	Loading and unloading of C&D materials.		

Complaint, Notification of Summons and Successful Prosecution

No complaint, notification of summons and successful prosecution were received in the reporting month.

Reporting Changes

No report changes in the reporting period.

Future Key Issues

Key issues to be considered in the next three months included:

Locations	Site Activities		
Barging Facility of Kai Tak West	Barging point operation (Spoil Disposal).		
Barging Facility of Central Tunnel	Handling and Disposal of C&D materials		
Barging Facility of Sports Park	Loading and unloading of C&D materials.		

Potential environmental impacts arising from the above construction activities are mainly associated with construction dust, construction noise, water pollution control, and waste management.

1 INTRODUCTION

Purpose of the Kai Tak Barging Facility under EP-436/2012/F was handed over to Highway Department from MTR on 22 December 2020. Gammon Construction Limited was commissioned by the Highway Department as the Civil Contractor to operate the Shatin to Central Link (Hung Hom – Admiralty Section) – Kai Tak Barging Facility and coordinate with the other Contractors, Bouygues Travaux Publics and Hip Hing Construction Limited. AECOM Asia Company Limited (AECOM) was appointed by Gammon Construction Limited as the Environmental Team (ET) to undertake the Environmental Monitoring and Audit (EM&A) programme during construction phase of the Project.

1.1 Purpose of the Report

1.1.1 This is the eighth monthly EM&A Report which summaries audit findings for the Project during the reporting period between 1 and 30 September 2021.

1.2 Report Structure

- 1.2.1 This monthly EM&A Report is organized as follows:
 - Section 1: Introduction
 - Section 2: Project Information
 - Section 3: Environmental Monitoring Requirement
 - Section 4: Implementation Status of Environmental Mitigation Measures
 - Section 5: Monitoring Results
 - Section 6: Environmental Site Inspection and Audit
 - Section 7: Environmental Non-conformance
 - Section 8: Future Key Issues
 - Section 9: Conclusions and Recommendations

2 **PROJECT INFORMATION**

2.1 Background

- 2.1.1 The Shatin to Central Link (SCL) is a 17km extension of the existing Ma On Shan Line (MOL) and East Rail Line (EAL) comprising (i) The East-West Corridor which extends the MOL from Tai Wai via East Kowloon to connect with the West Rail Line (WRL) at Hung Hom Station (HUH); and (ii) The North-South Corridor which is an extension of the East Rail Line (EAL) at Hung Hom across the harbour to Admiralty Station (ADM).
- 2.1.2 The Environmental Impact Assessment (EIA) Reports for SCL Hung Hom to Admiralty Section [SCL (HUH-ADM)] (Register No.: AEIAR-166/2012) was approved on 17 February 2012 under the Environmental Impact Assessment Ordinance (EIAO). Following the approval of the EIA Report, an Environmental Permit (EP) was granted on 22 March 2012, which covers SCL (HUH-ADM) EP No.: EP-436/2012), for the construction and operation. Variation of EP (VEP) was subsequently applied and the latest EP (EP No. EP-436/2012/F) was issued by the Director of Environmental Protection (DEP) on 23 January 2019. Further Environmental Permit (FEP-01/436/2012/F) was issued by the Director of Environmental Protection (DEP) on 6 April 2020 to cover the usage of the Kai Tak Barging Facility.
- 2.1.3 The usage of the Kai Tak Barging Facility had been divided into three different sectors and managed by different contractors, which are Gammon Construction Limited, Bouygues Travaux Publics and Hip Hing Construction Limited.
- 2.1.4 The site layout plan of the Project is shown in **Figure 1.1**.

2.2 Site Description

- 2.2.1 The major construction activities under this Project include:
 - (a) Barging Facility operation for Soil Disposal.

2.3 Construction Programme and Activities

2.3.1 The major construction activities undertaken in the reporting month are summarized in **Table 2.1**.

Table 2.1	Construction Activities	in the reporting month
-----------	--------------------------------	------------------------

Locations	Site Activities		
Barging Facility of Kai Tak West	Barging Point Operation (Spoil Disposal).		
Barging Facility of Central Tunnel	Handling and Disposal of C&D materials		
Barging Facility of Sports Park	Loading and unloading of C&D materials.		

2.3.2 The construction programme is presented in other EM&A monthly report under related Environmental Permits.

2.4 Project Organization

2.4.1 The project organization structure is shown in **Appendix A**. The key personnel contact names and numbers for the Project are summarized in **Table 2.2**.

 Table 2.2
 Contact Information of Key Personnel

Party	Role	Position	Name	Telephone	Fax
Arup-Mott MacDonald Joint Venture	Residential Engineer (ER)	Engineer's Representative	Mr. Patrick Lo	3619 5928	2268 3954
ERM	Independent Environmental Checker (IEC)	Independent Environmental Checker	Ms. Mandy To	2271 3313	2723 5660
Common	Contractor	Contracts Manager	Mr. Alan Yan	2516 8823	2516 6260
Gammon	Contractor	Environmental Manager	Ms Michelle Tang	9267 8866	2516 6260
AECOM	Contractor's Environmental Team (ET)	ET Leader	Mr. Y T Tang	3922 9393	2317 7609

2.5 Status of Environmental Licences, Notification and Permits

2.5.1 Relevant environmental licenses, permits and/or notifications on environmental protection for this Project and valid in the reporting month are summarized in **Table 2.3**.

Table 2.3 Status of Environmental Licenses, Notifications and Permits

Permit / License No.	Valid Period					
/ Notification/ Reference No.	En a ma		Status	Remarks		
Further Environmental Permit						
FEP-01/436/2012/F	6 Apr 2020	End of Project	Valid	FEP for Shatin to Central Link (Hung Hom – Admiralty Section) - Kai Tak Barging Facility		
Wastewater Discharge	e License					
-	-	-	-	-		
Construction Noise Pe	ermit					
GW-RE0378-21	21 May 2021	10 Nov 2021	Valid	Kai Tak Sports Park Temporary Barging Point (Contract No. HAB/KTSP/01)		
GW-RE0742-21	05 Aug 2021	02 Feb 2022	Valid	Barging Point Operation at Kai Tak Barging Facility – Kai Tak West (Contract No. HY/2014/07)		
GW-RE0423-21	10 May 2021	8 Nov 2021	Superseded	Barging Point Operation at Kai Tak Barging Facility – Central		
GW-RE0854-21	7 Sep 2021	2 Mar 2022	Valid	Tunnel (Contract No. HY/2018/08)		
Chemical Waste Prod	ucer Registratio	n		-		
5213-286-G2347-58	1 Feb 2021	End of Project	Valid	Chemical Waste Producer – Kai Tak Barging Facility (Kai Tak West)		
5111-236-B2557-02	25 Sep 2019	End of Project	Valid	Chemical Waste Producer – Central Kowloon Route – Central Tunnel		
5213-286-H3906-02	12 Feb 2019	End of Project	Valid	Chemical Waste Producer – Kai Tak Sports Park		
Marine Dumping Perm	nit	1		· · ·		
-	-	-	-	-		
Billing Account for Co	nstruction Was	te Disposal				
7033182	12 Feb 2019	End of Project	Account Active	Construction Waste Disposal Account (Main) for Kai Tak Sports Park		
7033555	11 Aug 2021	11 Nov 2021	Account Active	Construction Waste Disposal Account (Vessel) for Kai Tak Sports Park		
7034790	6 Aug 2019	End of Project	Account Active	Construction Waste Disposal Account (Main) for Central Kowloon Route – Central Tunnel		
7029909	22 Jan 2018	End of Project	Account Active	Construction Waste Disposal Account (Main) for Central Kowloon Route – Kai Tak West		
7031949	27 Aug 2021	25 Nov 2021	Account Active	Construction Waste Disposal Account (Vessel) for Central Kowloon Route – Kai Tak West		
Notification Under Air	Pollution Contr	ol (Construction	Dust) Regulation			
-	-	-	-	-		

3 ENVIRONMENTAL MONITORING REQUIREMENTS

3.1 Landscape and Visual

3.1.1 As per the EM&A Manuals, no impact for landscape and visual mitigation measures at Kai Tak Barging Facility. Therefore, no bi-weekly site inspection should be undertaken once every two weeks during the construction period.

4 IMPLEMENTATION STATUS OF ENVIRONMENTAL MITIGATION MEASURES

4.1.1 The Contractor has implemented environmental mitigation measures and requirements as stated in the EIA Reports, the EP and EM&A Manuals. The implementation status of the environmental mitigation measures during the reporting period is summarized in **Appendix C**.

Status of required submissions under the EP during the reporting period is summarised in **Table 4.1**.

Table 4.1 Status of Required Submission under Environmental Permit

EP Condition	Submission	Submission Date
Condition 3.2 of FEP-01/436/2012/F	Monthly EM&A Report for August 2021	14 September 2021

5 MONITORING RESULTS

5.1 Waste Management

5.1.1 C&D materials and wastes sorting were carried out on site. Receptacles were available for C&D wastes and general refuse collection.

For Central Kowloon Route – Kai Tak West (Contract: HY/2014/07)

5.1.2 No inert C&D material, general refuse was generated in the reporting month. No plastics, metals and paper/cardboard packaging were collected by recycle contractor in the reporting month. No chemical waste was collected by licensed contractor in the reporting period. No Type 1, Type 2 and Type 3 Marine sediment were disposed at Confined Marine Disposal Facility to the East of Sha Chau. The waste flow table under FEP-01/436/2012/F is annexed in Annex D1.

For Kai Tak Sports Park (Agreement No. CE 30/2018 (EP))

5.1.3 No inert C&D material, general refuse was generated in the reporting month. No plastics, metals and paper/cardboard packaging were collected by recycle contractor in the reporting month. No chemical waste was collected by licensed contractor in the reporting period. No Type 1, Type 2 and Type 3 Marine sediment were disposed at Confined Marine Disposal Facility to the East of Sha Chau. The waste flow table under FEP-01/436/2012/F is annexed in Annex D2.

For Central Kowloon Route – Central Tunnel (Contract: HY/2018/08)

- 5.1.4 No inert C&D material, general refuse was generated in the reporting month. No plastics, metals and paper/cardboard packaging were collected by recycle contractor in the reporting month. No chemical waste was collected by licensed contractor in the reporting period. No Type 1, Type 2 and Type 3 Marine sediment were disposed at Confined Marine Disposal Facility to the East of Sha Chau. The waste flow table under FEP-01/436/2012/F is annexed in Annex D3.
- 5.1.5 The Contractor is advised to properly maintain on site C&D materials and wastes collection, sorting and recording system and maximize reuse / recycle of C&D materials and wastes. The

Contractor is reminded to properly maintain the site tidiness and dispose of the wastes accumulated on site regularly and properly.

5.1.6 The Contractor is reminded that chemical waste containers should be properly treated and stored temporarily in designated chemical waste storage area on site in accordance with the Code of Practise on the Packaging, Labelling and Storage of Chemical Wastes.

6 ENVIRONMENTAL SITE INSPECTION AND AUDIT

- 6.1.1 Site inspections were carried out on a weekly basis to monitor the implementation of proper environmental pollution control and mitigation measures for the Project. A summary of the mitigation measures implementation schedule is provided in **Appendix B**.
- 6.1.2 In the reporting month, 5 site inspections were carried out on 1, 8, 15, 21 and 29 September 2021. Joint inspections with the IEC, ER, the Contractor and the ET were conducted on 15 September 2021. No non-compliance was recorded during the site inspection. Details of observations and reminders recorded during the site inspections are presented in **Table 6.1** and **Table 6.2** respectively.

Parameters	Date	Observations and Recommendations	Follow-up
Air Quality	8 Sep 2021	• The haul road was observed to be dry at KTBF-CT. The Contractor (Bouygues) should provide adequate and efficient watering for dust suppression. The contractor should also consider increasing the frequency of watering for dusty materials handling.	This item was rectified on 15 Sep 2021.
	21 Sep 2021	• Dark smoke was observed on the barge at KFBF-CT. The Contractor (Bouygues) was reminded to provide proper maintenance.	This item was rectified on 29 Sep 2021.
Noise	Nil	Nil	Nil
Water Quality	15 Sep 2021	 No vehicle washing facility was observed at Gate 2 of KTBF-CT. Vehicle washing facility should be provided. (Bouygues) 	This item was rectified on 21 Sep 2021.
Waste/ Chemical Management	1 Sep 2021	 Chemical container was observed without drip tray at KTBF-CT. The contractor should provide drip tray for chemical container. (Bouygues) 	This item was rectified on 8 Sep 2021.
Permits/ Licenses	Nil	Nil	Nil

Table 6.1 Observations and Recommendations of Site Audit

Table 6.2 Reminders and Recommendations of Site Audit

Parameters	Date	Observations and Recommendations	Follow-up
Air Quality	21 Sep 2021	 <u>Reminder</u> A part of the cover of the tipping hall was observed deficient at KTBF-KTW. The Contractor (Gammon) was reminded to maintain and repair it properly. 	Follow up inspection is required.
Air Quality	29 Sep 2021	 <u>Reminder</u> The cover of the tipping hall was observed deficient at KTBF-CT. The Contractor (Bouygues) was reminded to maintain and repair it properly. 	Follow up inspection is required.
Noise	Nil	Nil	Nil
	1 Sep 2021	 <u>Reminder</u> Stagnant water was observed in the steel bar at KTBF-KTW. The contractor was reminded to remove the stagnant water. (Gammon) 	This item was rectified on 8 Sep 2021.
Water Quality	1 Sep 2021	 <u>Reminder</u> The contractor was reminded to provide extra bunding at KTBF- Sport Park to prevent any material from dropping to the marine. (Hip Hing) 	This item was rectified on 8 Sep 2021.
Quanty	8 Sep 2021	Reminder The contractor (Hip Hing) was reminded to provide extra bunding at KTBF- Sport Park to prevent any material from dropping to the marine.	This item was rectified on 15 Sep 2021.
	21 Sep 2021	 <u>Reminder</u> The Contractor (Hip Hing) was reminded to remove the sandy materials near the bunding of KTBF-Sport Park. 	This item was rectified on 29 Sep 2021.
Waste/ Chemical Management	1 Sep 2021	 <u>Reminder</u> Empty chemical container was observed at KTBF-CT. The contractor was reminded to remove empty chemical container. (Bouygues) 	This item was rectified on 8 Sep 2021.
Permits/ Licenses	Nil	Nil	Nil

- 6.1.3 No follow-up actions were requested by Contractor's ET on 29 September 2021.
- 6.1.4 Most of the follow-up actions requested by Contractor's ET and IEC during the site inspection were undertaken as reported by the Contractor and confirmed in the following weekly site inspection conducted during the reporting period.

7 ENVIRONMENTAL NON-CONFORMANCE

7.1 Summary of Environmental Non-Compliance

7.1.1 No environmental non-compliance was recorded in the reporting month.

7.2 Summary of Environmental Complaints

7.2.1 No environmental related complaint was received in the reporting month. Cumulative statistics on complaint is provided in **Appendix C**.

7.3 Summary of Environmental Summon and Successful Prosecutions

7.3.1 No environmental related prosecution or notification of summons was received in the reporting month. Cumulative statistics on notification of summons and successful prosecutions is provided in **Appendix C**.

8 FUTURE KEY ISSUES

8.1 Construction Programme for the Next Three Months

8.1.1 The major construction works between October to December 2021 are provided in **Table 8.1**.

Table 8.1 Construction Activities in the coming three months

Locations	Site Activities
Barging Facility of Kai Tak West	Barging point operation (Spoil Disposal).
Barging Facility of Central Tunnel	 Handling and Disposal of C&D materials.
Barging Facility of Sports Park	 Loading and unloading of C&D materials.

8.2 Key Issues for the Coming Month

8.2.1 Potential environmental impacts arising from the above construction activities are mainly associated with construction dust, construction noise, and waste management.

9 CONCLUSIONS AND RECOMMENDATIONS

9.1 Conclusions

- 9.1.1 5 nos. of environmental site inspections were carried out in September 2021. Recommendations on remedial actions were given by ET and IEC to the Contractor for the deficiencies identified during the site audit.
- 9.1.2 Referring to the Contractor's information, no environmental complaint, notification of summons and successful prosecution was received in the reporting month.

9.2 Recommendations

9.2.1 According to the environmental site inspections performed in the reporting month, the following recommendations were provided: -

Air Quality Impact

- The Contractor was reminded to provide adequate and efficient watering for dust suppression on haul road.
- The Contractor was reminded to provide proper maintenance on the barge to prevent dark smoke emission.
- The Contractor was reminded to provide proper maintenance on the cover of tipping hall.

Construction Noise

• No specific observation was identified in the reporting month.

Water Quality Impact

- The Contractor was reminded to provide precautionary measures, e.g. sandbags, to prevent any materials drop to the marine.
- The contractor was reminded to remove the stagnant water on the site.
- The contractor was reminded to provide vehicle washing facility at site entrance.

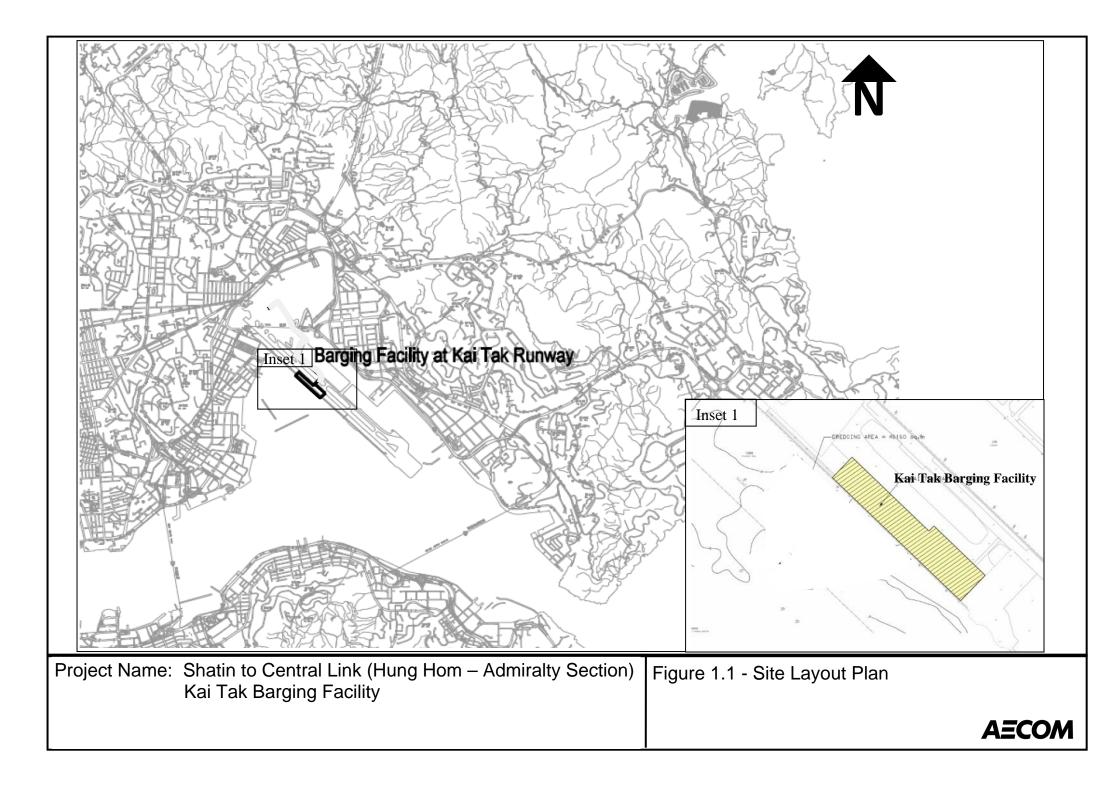
Chemical and Waste Management

- The Contractor was reminded to provide precautionary measures, e.g., drip tray and bunding, to prevent the leakage from the chemical containers
- The contractor was reminded to remove empty chemical container.

Permits/licenses

• No specific observation was identified in the reporting month.

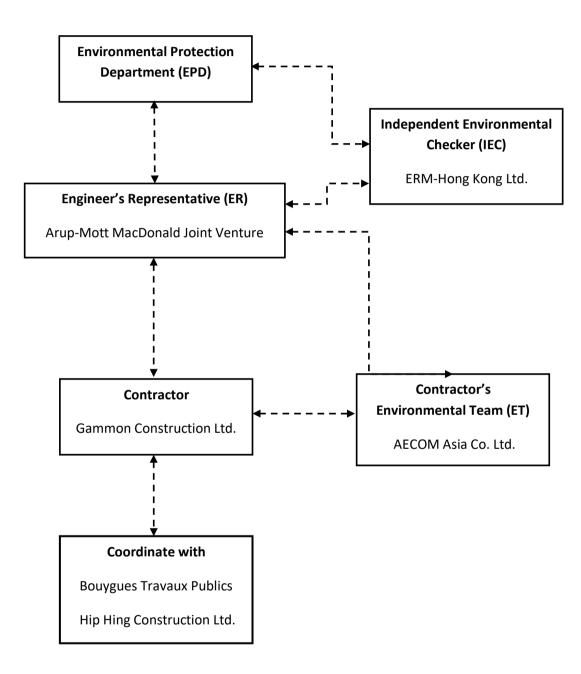
FIGURES



Annex A

Project Organization Structure

Annex A Project Organization Structure



Annex B

Implementation Schedule of Environmental Mitigation Measures

EIA Ref. / EM&A Log Ref.	Recommended Mitigation Measures	Objectives of the Recommended Measures & Main Concern to Address	Who to implement the measures?	Location of the measure	When to implement the measures?	Implementation Status
Ecological	Impact					
S5.134	Accidental chemical spillage and construction site run-off to the receiving water bodies, mitigation measures such as removing the pollutants before discharge into storm drain and paving the section of construction road between the wheel washing bay and the public road as suggested in Sections 11.216 and 11.219 to 11.256 of the EIA Report shall be adopted.	To minimize the contamination of wastewater discharge	Contractor	All land based works areas	Construction Phase	N/A
Landscape	and Visual Impact					
Constructio	on Phase					
Table 7.9	CM1 - Trees unavoidably affected by the works shall be transplanted as far as possible in accordance with ETWB TC(W) 3/2006 – Tree Preservation.	Transplanting and reuse of affected trees.	MTR	Works Sites	Construction Phase	N/A
Table 7.9	CM2a - Compensatory tree planting shall be provided in accordance with ETWB TC(W) 3/2006 – Tree Preservation to compensate for felled trees and maintained until end of the establishment period.	Compensation for the removal of existing trees due to the Project.	MTR	Works Sites	Construction Phase	N/A
Table 7.9	CM2b - Compensatory shrub planting shall be provided to compensate for the loss of shrub planting in amenity areas.	Compensation for the removal of existing shrub planting due to the Project.	MTR	Works Sites	Construction Phase	N/A
Table 7.9	CM3 - Control of night-time lighting glare	Minimize the night time glare due to the Project during construction phase	MTR	Works Sites	Construction Phase	N/A
Table 7.9	CM4 - Erection of decorative screen hoarding compatible with the surrounding setting.	Minimize the visual impact of the Project during construction phase	MTR	Works Sites	Construction Phase	N/A
Table 7.9	CM5 - Management of facilities on work sites which give control on the height and disposition/arrangement of all facilities on the works site to minimize visual impact to adjacent VSRs	Control of height and deposition/ arrangement of temporary facilities in works areas	MTR	Works Sites	Construction Phase	N/A
Table 7.9	CM6 - All hard and soft landscape areas disturbed temporarily during construction shall be reinstated on like-to-like basis to the satisfaction of the relevant Government Departments.	Reinstatement of temporary works areas.	MTR	Works Sites	Construction Phase	N/A
Constructio	on Dust Impact					
Table 8.5	 Barging facilities: (i) Transportation of spoils to the barging point – Pave all road surfaces within the barging facilities and provide watering once along with the haul road for every working hours to reduce dust emission by 91.7%. This dust suppression efficiency is derived based on the average haul road traffic, average evaporation rate and an assumed application intensity of 1.0 L/m² once every working hour. Any potential dust impact and watering mitigation would be subject to the actual site condition. For example, a construction activity that produces inherently wet conditions or in cases under rainy weather, the above water application intensity may not be unreservedly applied. While the above watering frequency is to be followed, the extent of watering may vary depending on actual site conditions but should be sufficient to maintain an equivalent intensity of no less than 1.0 L/m² to achieve the removal efficiency. The dust levels would be monitored and managed under an EM&A programme as specified in the EM&A Manual. (ii) Unloading of spoil materials – Undertake the unloading process within a 3-sided screen with top tipping hall. Provide water spraying and flexible dust curtains at the discharge point for dust suppression. 	To minimize dust impacts	Contractor	All barging points	Construction phase	@ @
_	(iii) Vehicles leaving the barging facilities – Pass vehicles through the wheel washing facilities provided at site exits.					@
S8.89	Enclosing the unloading process at barging point by a 3-sided screen with top tipping hall, provision of water spraying and flexible dust curtains to reduce dust emission	To minimize dust impact	Contractor	All barging points	Construction phase	V

EIA Ref. / EM&A Log Ref.	Recommended Mitigation Measures	Objectives of the Recommended Measures & Main Concern to Address	Who to implement the measures?	Location of the measure	When to implement the measures?	Implementation Status
S8.90	 Dust suppression measures stipulated in the Air Pollution Control (Construction Dust) Regulation and good site practices: Use of regular watering to reduce dust emissions from exposed site surfaces and unpaved reade particularly during dry weather. 	To minimize dust impacts	Contractor	Works areas	Construction phase	V
	 roads, particularly during dry weather. Use of frequent watering for particularly dusty construction areas and areas close to ASRs. Side enclosure and covering of any aggregate or dusty material storage piles to reduce emissions. Where this is not practicable owing to frequent usage, watering shall be applied to encroact fines. 					V V
	 aggregate fines. Open stockpiles shall be avoided or covered. Where possible, prevent placing dusty material storage piles near ASRs. 					V
	 Tarpaulin covering of all dusty vehicle loads transported to, from and between site locations. Establishment and use of vehicle wheel and body washing facilities at the exit points of the site. Provision of wind shield and dust extraction units or similar dust mitigation measures at the loading area of barging point, and use of water sprinklers at the loading area where dust generation is likely during the loading process of loose material, particularly in dry seasons/ 					V @ V
	 periods. Provision of not less than 2.4m high hoarding from ground level along site boundary where adjoins a road, streets or other accessible to the public except for a site entrance or exit. 					N/A
	 Imposition of speed controls for vehicles on site haul roads. Where possible, routing of vehicles and positioning of construction plant shall be at the maximum possible distance from ASRs. 					N/A
	 Every stock of more than 20 bags of cement or dry pulverised fuel ash (PFA) shall be covered entirely by impervious sheeting or placed in an area sheltered on the top and the 3 sides. Instigation of an environmental monitoring and auditing program to monitor the construction 					N/A
	process in order to enforce controls and modify method of work if dusty conditions arise					N/A
	 Dust suppression measures (con't) De-bagging, batching and mixing processes carried out in sheltered areas during the use of 	To minimize dust impacts	Contractor	Works areas	Construction phase	N/A
	 bagged cement The portion of any road where along the site boundary should be kept clear of dusty materials. Use of frequent watering for any dusty construction process (e.g. breaking works) to reduce dust emissions. 					V V
	 Emission from Vehicles and Plants All vehicles shall be shut down in intermittent use. Only well-maintained plant should be operated on-site and plant should be serviced regularly to avoid emission of black smoke. All diesel fuelled construction plant within the works areas shall be powered by ultra low sulphur 	Reduce air pollution emission from construction vehicles and plants	Contractor	Works areas	Construction phase	V V V
	diesel fuel (ULSD)					, v
	pise Impact					
Sonstruction		To minimize	Contractor	Works areas	Construction	
9.55	 The following good site practices shall be implemented: Only well-maintained plant shall be operated on-site and plant shall be serviced regularly during the construction program 	construction noise impact	Contractor	WOIKS aleas	phase	V
	 Silencers or mufflers on construction equipment shall be utilized and shall be properly maintained during the construction program Mobile plant, if any, shall be sited as far from NSRs as possible 					
	 Machines and plant (such as trucks) that may be in intermittent use shall be shut down between work periods or shall be throttled down to a minimum Plant known to emit noise strongly in one direction shall, wherever possible, be orientated so 					V N/A
	 Plant known to emit holse strongly in one direction shall, wherever possible, be orientated so that the noise is directed away from the nearby NSRs Material stockpiles and other structures shall be effectively utilized, wherever practicable, in 					
					I	N/A

Shatin to Central Link (Hung Hom – Admiralty Section) Kai Tak Barging Facility

AECOM

EIA Ref. / EM&A Log Ref.	Recommended Mitigation Measures	Objectives of the Recommended Measures & Main Concern to Address	Who to implement the measures?	Location of the measure	When to implement the measures?	Implementation Status
/	 screening noise from on-site construction activities Install movable noise barriers, acoustic mat or full enclosure, screen the noisy plants during operation Air compressors or Hand-held breaker shall be fitted with valid noise emission labels during operation 	To minimize construction noise impact	Contractor	Works areas	Construction phase	N/A N/A
Water Quali					1	
Constructio	on Phase					
S11.216	 The following mitigation measures are proposed to minimize the potential water quality impacts from the construction works at or close to the seafront: Temporary storage of construction materials (e.g. equipment, filling materials, chemicals and fuel) and temporary stockpile of construction and demolition materials shall be located well 	To minimize release of construction wastes from construction works at or close to the seafront	Contractor	Construction works at or close to the seafront	Construction Phase	V
	 away from the seawater front and storm drainage during carrying out of the works. Stockpiling of construction and demolition materials and dusty materials shall be covered and located away from the seawater front and storm drainage. Construction debris and spoil shall be covered up and/or disposed of as soon as possible to avoid being washed into the nearby receiving waters. 					V N/A
S11.222 to 11.245	 The site practices outlined in ProPECC PN 1/94 "Construction Site Drainage" shall be followed where practicable. <u>Surface Run-off</u> Surface run-off from construction sites shall be discharged into storm drains via adequately designed sand/silt removal facilities such as sand traps, silt traps and sedimentation basins. Channels or earth bunds or sand bag barriers shall be provided on site to properly direct stormwater to such silt removal facilities. Perimeter channels at site boundaries shall be provided where necessary to intercept storm run-off from outside the site so that it will not wash across the site. Catchpits and perimeter channels 	To minimize water quality impacts from construction site runoff and general construction activities	Contractor	Works areas	Construction Phase	@
	 shall be constructed in advance of site formation works and earthworks. Silt removal facilities, channels and manholes shall be maintained and the deposited silt and grit shall be removed regularly, at the onset of and after each rainstorm to prevent local flooding. Any practical options for the diversion and re-alignment of drainage shall comply with both engineering and environmental requirements in order to provide adequate hydraulic capacity of all drains. Minimum distances of 400 m shall be maintained between the disense paints of capacity of all drains. 					V
	 distances of 100 m shall be maintained between the discharge points of construction site runoff and the existing saltwater intakes. Construction works shall be programmed to minimize soil excavation works in rainy seasons (April to September). If excavation in soil cannot be avoided in these months or at any time of year when rainstorms are likely, for the purpose of preventing soil erosion, temporary exposed slope surfaces shall be covered e.g. by tarpaulin, and temporary access roads shall be provided (e.g. along the crest / edge of excavation) to prevent storm runoff from washing across exposed soil surfaces. Arrangements shall always be in place in such a way that adequate surface protection measures can be safely carried out 					V
	 well before the arrival of a rainstorm. Earthworks final surfaces shall be well compacted and the subsequent permanent work or surface protection shall be carried out immediately after the final surfaces are formed to prevent erosion caused by rainstorms. Appropriate drainage like intercepting channels shall be provided where necessary. Measures shall be taken to minimize the ingress of rainwater into trenches. If excavation of trenches in 					N/A N/A
	 wet seasons is necessary, they shall be dug and backfilled in short sections. Rainwater pumped out from trenches or foundation excavations shall be discharged into storm drains via silt removal facilities. Open stockpiles of construction materials (e.g. aggregates, sand and fill material) on sites shall be covered with tarpaulin or similar fabric during rainstorms. 					V
	 Manholes (including newly constructed ones) shall always be adequately covered and temporarily sealed so as to prevent silt, construction materials or debris from getting into the drainage system, and to prevent storm run-off from getting into foul sewers. Discharge of surface run-off into foul sewers must always be prevented in order not to unduly overload the foul sewerage system. 					N/A V

EIA Ref. / EM&A Log Ref.	Recommended Mitigation Measures	Objectives of the Recommended Measures & Main Concern to Address	Who to implement the measures?	Location of the measure	When to implement the measures?	Implementation Status
	 Good site practices shall be adopted to remove rubbish and litter from construction sites so as to prevent the rubbish and litter from spreading from the site area. It is recommended to clean the construction sites on a regular basis. 					
	 Boring and Drilling Water Water used in ground boring and drilling for site investigation or rock / soil anchoring shall as far as practicable be re-circulated after sedimentation. When there is a need for final disposal, the 					N/A
	wastewater shall be discharged into storm drains via silt removal facilities. Wheel Washing Water					V
	 All vehicles and plant shall be cleaned before they leave a construction site to minimize the deposition of earth, mud, debris on roads. A wheel washing bay shall be provided at every site exit if practicable and wash-water shall have sand and silt settled out or removed before discharging into storm drains. The section of construction road between the wheel washing bay and the public road shall be paved with backfall to reduce vehicle tracking of soil and to prevent site run-off from entering public road 					
	drains. <u>Bentonite Slurries</u>					N/A
	• Bentonite slurries used in diaphragm wall and bore-pile construction shall be reconditioned and used again wherever practicable. If the disposal of a certain residual quantity cannot be avoided, the bentonite slurries shall either be dewatered or mixed with inert fill material for disposal to a public filling					N/A
	 area. If the used bentonite slurry is intended to be disposed of through the public drainage system, it shall be treated to the respective effluent standards applicable to foul sewer, storm drains or the receiving waters as set out in the TM-DSS. 					
	Water for Testing & Sterilization of Water Retaining Structures and Water Pipes					N/A
	 Water used in water testing to check leakage of structures and pipes shall be used for other purposes as far as practicable. Surplus unpolluted water will be discharged into storm drains. 					N/A
	 Sterilization is commonly accomplished by chlorination. Specific advice from EPD shall be sought during the design stage of the works with regard to the disposal of the sterilizing water. The sterilizing water shall be used again wherever practicable. 					
	Acid Cleaning, Etching and Pickling Wastewater					V
	 Acidic wastewater generated from acid cleaning, etching, pickling and similar activities shall be neutralized to within the pH range of 6 to 10 before discharging into foul sewers. If there is no public foul sewer in the vicinity, the neutralized wastewater shall be tankered off site for disposal into foul 					
	sewers or treated to a standard acceptable to storm drains and the receiving waters. Wastewater from Site Facilities					N/A
	• Wastewater collected from any temporary canteen kitchens, including that from basins, sinks and floor drains, shall be discharged into foul sewer via grease traps. In case connection to the public foul sewer is not feasible, wastewater generated from kitchens or canteen, if any, shall be collected in a temporary					
	storage tank. A licensed waste collector shall be deployed to clean the temporary storage tank on a regular basis.					N/A
	 Drainage serving an open oil filling point shall be connected to storm drains via petrol interceptors with peak storm bypass. 					V
	• Vehicle and plant servicing areas, vehicle wash bays and lubrication bays shall as far as possible be located within roofed areas. The drainage in these covered areas shall be connected to foul sewers via					
	a petrol interceptor. Oil leakage or spillage shall be contained and cleaned up immediately. Waste oil shall be collected and stored for recycling or disposal in accordance with the Waste Disposal Ordinance.					
611.246 & 1.247	Construction work force sewage discharges on site are expected to be discharged to the nearby existing trunk sewer or sewage treatment facilities. If disposal of sewage to public sewerage system is not feasible, appropriate numbers of portable toilets shall be provided by a licensed contractor to serve the construction workers over the construction site to prevent direct disposal of sewage into the water environment. The Contractor shall also be responsible for waste disposal and maintenance practices.	To minimize water quality impacts due to sewage generated from construction workforce	Contractor	Works areas	Construction Phase	N/A
	Notices shall be posted at conspicuous locations to remind the workers not to discharge any sewage or wastewater into the nearby environment.					

EIA Ref. / EM&A Log Ref.	Recommended Mitigation Measures	Objectives of the Recommended Measures & Main Concern to Address	Who to implement the measures?	Location of the measure	When to implement the measures?	Implementation Status
S11.248	In case seepage of uncontaminated groundwater occurs, groundwater shall be pumped out from the works areas and discharged into the storm system via silt removal facilities. Uncontaminated groundwater from dewatering process shall also be discharged into the storm system via silt traps.	To minimize impact from discharge of uncontaminated groundwater	Contractor	Works areas	Construction Phase	V
S11.252	 The following good site practices shall be adopted for the proposed barging points: all vessels shall be sized so that adequate clearance is maintained between vessels and the seabed in all tide conditions, to ensure that undue turbidity is not generated by turbulence from vessel movement or propeller wash all hopper barges shall be fitted with tight fitting seals to their bottom openings to prevent leakage of material construction activities shall not cause foam, oil, grease, scum, litter or other objectionable matter to be present on the water within the site loading of barges and hoppers shall be controlled to prevent splashing of material into the surrounding water. Barges or hoppers shall not be filled to a level that will cause the overflow of materials or polluted water during loading or transportation 	To minimize water quality impacts generated from the barging points.	Contractor	Barging points	Construction Phase	N/A
S11.253	There is a need to apply to EPD for a discharge licence for discharge of effluent from the construction site under the WPCO. The discharge quality must meet the requirements specified in the discharge licence. All the runoff and wastewater generated from the works areas shall be treated so that it satisfies all the standards listed in the TM-DSS. Minimum distances of 100 m shall be maintained between the discharge points of construction site effluent and the existing seawater intakes. The beneficial uses of the treated effluent for other on-site activities such as dust suppression, wheel washing and general cleaning etc., can minimize water consumption and reduce the effluent discharge volume. If monitoring of the treated effluent quality from the works areas is required during the construction phase of the Project, the monitoring shall be carried out in accordance with the WPCO license which is under the ambit of Regional Office (RO) of EPD.	To minimize water quality impact from effluent discharges from construction sites	Contractor	All construction works areas	Construction Phase	N/A
611.254	Contractor must register as a chemical waste producer if chemical wastes would be produced from the construction activities. The Waste Disposal Ordinance (Cap 354) and its subsidiary regulations in particular the Waste Disposal (Chemical Waste) (General) Regulation shall be observed and complied with for control of chemical wastes.	To minimize water quality impact from accidental spillage of chemical	Contractor	All construction works areas	Construction Phase	V
\$11.255	Any service shop and maintenance facilities shall be located on hard standings within a bunded area, and sumps and oil interceptors shall be provided. Maintenance of vehicles and equipment involving activities with potential for leakage and spillage shall only be undertaken within the areas appropriately equipped to control these discharges.	To minimize water quality impact from accidental spillage of chemical	Contractor	All construction works areas	Construction Phase	N/A
\$11.256	Disposal of chemical wastes shall be carried out in compliance with the Waste Disposal Ordinance. The "Code of Practice on the Packaging, Labelling and Storage of Chemical Wastes" published under the Waste Disposal Ordinance details the requirements to deal with chemical wastes. General requirements are given as follows:	To minimize water quality impact from accidental spillage of chemical	Contractor	All construction works areas	Construction Phase	
	 Suitable containers shall be used to hold the chemical wastes to avoid leakage or spillage during storage, handling and transport. Chemical waste containers shall be suitably labelled, to notify and warn the personnel who are benefities to avoid leakage or spillage during storage. 					V V
	 handling the wastes, to avoid accidents. Storage area shall be selected at a safe location on site and adequate space shall be allocated to the storage area. 					V
Vaste Mana	agement Implications					
Constructio	n Phase					
S12.75	 Good Site Practices and Waste Reduction Measures Prepare a Waste Management Plan (WMP) approved by the Engineer/Supervising Officer of the Project based on current practices on construction sites. 	To reduce waste management impacts	Contractor	All Work Sites	Construction Phase	V
	 Training of site personnel in, site cleanliness, proper waste management and chemical handling procedures; Provision of sufficient waste disposal points and regular collection of waste; 					V V

S12.75	Good Site Practices and Waste Reduction Measures	To reduce waste	Contractor	All Work Sites
	 Prepare a Waste Management Plan (WMP) approved by the Engineer/Supervising Officer of the Project based on current practices on construction sites. Training of site personnel in, site cleanliness, proper waste management and chemical handling procedures; Provision of sufficient waste disposal points and regular collection of waste; 	management impacts		

EIA Ref. / EM&A Log Ref.	Recommended Mitigation Measures	Objectives of the Recommended Measures & Main Concern to Address	Who to implement the measures?	Location of the measure	When to implement the measures?	Implementation Status
	 Appropriate measures to minimize windblown litter and dust during transportation of waste by either covering trucks or by transporting wastes in enclosed containers; Regular cleaning and maintenance programme for drainage systems, sumps and oil interceptors; and Separation of chamical wastes for encoded handling and enprepriate treatment. 					V N/A V
612.76	Separation of chemical wastes for special handling and appropriate treatment.	To ophiovo wooto	Contractor	All Work Sites	Construction	v
12.76	 Good Site Practices and Waste Reduction Measures (con't) Sorting of demolition debris and excavated materials from demolition works to recover reusable/ recyclable portions (i.e. soil, broken concrete, metal etc.); 	To achieve waste reduction	Contractor	All Work Sites	Phase	V
	 Segregation and storage of different types of waste in different containers, skips or stockpiles to enhance reuse or recycling of materials and their proper disposal; 				Construction Phase Construction Phase Construction Phase	V
	 Encourage collection of aluminum cans by providing separate labeled bins to enable this waste to be segregated from other general refuse generated by the workforce; 					N/A
	 Proper storage and site practices to minimize the potential for damage or contamination of construction materials; 					N/A N/A
	 Plan and stock construction materials carefully to minimize amount of waste generated and avoid unnecessary generation of waste; and Training shall be provided to workers about the concepts of site cleanliness and appropriate 					V N/A
	waste management procedures, including waste reduction, reuse and recycle.					
\$12.77	Good Site Practices and Waste Reduction Measures (con't) The Contractor shall prepare and implement a WMP as part of the EMP in accordance with ETWB TCW No. 19/2005 which describes the arrangements for avoidance, reuse, recovery, recycling, storage, collection, treatment and disposal of different categories of waste to be generated from the construction activities. Such a management plan shall incorporate site specific factors, such as the designation of areas for segregation and temporary storage of reusable and recyclable materials. The EMP shall be submitted to the Engineer for approval. The Contractor shall implement the waste management practices in the EMP throughout the construction stage of the Project. The EMP shall be reviewed regularly and updated by the Contractor, preferably in a monthly basis.	To achieve waste reduction	Contractor	All Work Sites		V
12.78	Good Site Practices and Waste Reduction Measures (con't) C&D materials would be reused in other local concurrent projects as far as possible. If all reuse outlets are exhausted during the construction phase, the C&D materials would be disposed of at Taishan, China as a last resort.	To achieve waste reduction	Contractor	All Work Sites		N/A
312.79	 Storage, Collection and Transportation of Waste Should any temporary storage or stockpiling of waste is required, recommendations to minimize the impacts include: Waste, such as soil, shall be handled and stored well to ensure secure containment, thus minimizing the potential of pollution; Maintain and clean storage areas routinely; Stockpiling area shall be provided with covers and water spraying system to prevent materials from wind-blown or being washed away; and 	To minimize potential adverse environmental impacts arising from waste storage	Contractor	Work Sites		N/A V V
212 00	Different locations shall be designated to stockpile each material to enhance reuse. Storage, Collection and Transportation of Waste (con't)	To minimize potential	Contractor	Work Sites	Construction	N/A
312.80	 Storage, Collection and Transportation of Waste (con't) Waste haulier with appropriate permits shall be employed by the Contractor for the collection and transportation of waste from works areas to respective disposal outlets. The following suggestions shall be enforced to minimize the potential adverse impacts: Remove waste in timely manner Waste collectors shall only collect wastes prescribed by their permits Impacts during transportation, such as dust and odour, shall be mitigated by the use of covered trucks or in enclosed containers Obtain relevant waste disposal permits from the appropriate authorities, in accordance with the Waste Disposal Ordinance (Cap. 354), Waste Disposal (Charges for Disposal of Construction Waste) Regulation (Cap. 345) and the Land (Miscellaneous Provisions) Ordinance (Cap. 28) 	To minimize potential adverse environmental impacts arising from waste collection and disposal	Contractor	VVUIK SILES	Construction Phase	V V N/A V

Shatin to Central Link (Hung Hom – Admiralty Section) Kai Tak Barging Facility

AECOM

EIA Ref. / EM&A Log Ref.	Recommended Mitigation Measures	Objectives of the Recommended Measures & Main Concern to Address	Who to implement the measures?	Location of the measure	When to implement the measures?	Implementation Status
	 Waste shall be disposed of at licensed waste disposal facilities Maintain records of quantities of waste generated, recycled and disposed 					V
S12.81	 Storage, Collection and Transportation of Waste (con't) Implementation of trip ticket system with reference to DevB TC(W) No.6/2010 to monitor disposal of waste and to control fly-tipping at PFRFs or landfills. A recording system for the amount of waste generated, recycled and disposed (including disposal sites) shall be proposed. 	To minimize potential adverse environmental impacts arising from waste collection and disposal	Contractor	Work Sites	Construction Phase	V
S12.83 – 12.86	 Sorting of C&D Materials Sorting to be performed to recover the inert materials, reusable and recyclable materials before disposal off-site. Specific areas shall be provided by the Contractors for sorting and to provide temporary storage areas for the sorted materials. The C&D materials shall at least be segregated into inert and non-inert materials, in which the inert portion could be reused and recycled as far as practicable before delivery to PFRFs as mentioned for beneficial use in other projects. While opportunities for reusing the non-inert portion shall be investigated before disposal of at designated landfills. Possibility of reusing the spoil in the Project will be continuously investigated in the detailed design and construction stages, it includes backfilling to cut and cover construction works for the hung been equal to provide tempole. 	To minimize potential adverse environmental impacts during the handling, transportation and disposal of C&D materials	Contractor	Work Sites	Construction Phase	V V V
S12.91 – 12.94	 Hung Hom south and north approach tunnels. Sediments (con't) Stockpiling of contaminated sediments shall be avoided as far as possible. If temporary stockpiling of contaminated sediments is necessary, the excavated sediment shall be covered by tarpaulin and the area shall be placed within earth bunds or sand bags to prevent leachate from entering the ground, nearby drains and/or surrounding water bodies. The stockpiling areas shall be completely paved or covered by linings in order to avoid contamination to underlying soil or groundwater. Separate and clearly defined areas shall be provided for stockpiling of contaminated and uncontaminated materials. Leachate, if any, shall be collected and discharged according to the Water Pollution Control Ordinance (WPCO). In order to minimise the potential odour / dust emissions during excavation and transportation of the sediment, the excavated sediments shall be wetted during excavation / material handling and shall be properly covered when placed on trucks or barges. Loading of the excavated sediment slurry to the surrounding water. The barge transporting the sediments to the designated disposal sites shall be equipped with tight fitting seals to prevent leakage and shall not be filled to a level that would cause overflow of materials or laden water during loading or transportation. In addition, monitoring of the barge loading shall be conducted to ensure that loss of material does not take place during transportation. Transport barges or vessels shall be equipped with automatic self-monitoring devices as specified by the DEP. In order to minimise the exposure to contaminated materials, workers shall, when necessary, wear appropriate personal protective equipments (PPE) when handling contaminated sediments. Adequate washing and cleaning facilities shall also be provided on site. 	To ensure handling of sediments are in accordance to statutory requirements	Contractor	Work Sites, Sediment disposal sites	Construction Phase	N/A
S12.95	 Sediments (con't) A possible arrangement for Type 3 disposal is by geosynthetic containment. A geosynthetic containment method is a method whereby the sediments are sealed in geosynthetic containers and, at the disposal site, the containers would be dropped into the designated contaminated mud pit where they would be covered by further mud disposal and later by the mud pit capping, thereby meeting the requirements for fully confined mud disposal. The technology is readily available for the manufacture of the geosynthetic containers to the project-specific requirements. Similar disposal methods have been used for projects in Europe, the USA and Japan and the issues of fill retention by the geosynthetic fabrics, possible rupture of the containers and sediment loss due to impact of the container on the seabed have been addressed. 	To ensure handling of sediments are in accordance to statutory requirements	Contractor	Work Sites, Sediment disposal sites	Construction Phase	N/A

EIA Ref. / EM&A Log Ref.	Recommended Mitigation Measures	Objectives of the Recommended Measures & Main Concern to Address	Who to implement the measures?	Location of the measure	When to implement the measures?	Implementation Status
S12.97	Containers for Storage of Chemical Waste The Contractor shall register with EPD as a chemical waste producer and to follow the guidelines stated in the Code of Practice on the Packaging, Labelling and Storage of Chemical Wastes. Containers used for storage of chemical waste shall:	To register with EPD as a Chemical waste producer and store chemical waste in	Contractor	Work Sites	Construction Phase	
	• Be compatible with the chemical wastes being stored, maintained in good condition and securely sealed;	appropriate containers				V
	 Have a capacity of less than 450 litters unless the specifications have been approved by EPD; and 					V
_	Display a label in English and Chinese in accordance with instructions prescribed in Schedule 2 of the Waste Disposal (Chemical Waste) (General) Regulation.				Construction	V
S12.98	 Chemical Waste Storage Area Be clearly labeled to indicate corresponding chemical characteristics of the chemical waste and used for storage of chemical waste only; Be enclosed on at least 3 sides; Have an impermeable floor and bunding, of capacity to accommodate 110% of the volume of the largest container or 20% by volume of the chemical waste stored in that area, whichever is the constant. 	To prepare appropriate storage areas for chemical waste at works areas	Contractor	Work Sites	Construction Phase	V V V
	 greatest; Have adequate ventilation; Be covered to prevent rainfall from entering; and Be properly arranged so that incompatible materials are adequately separated. 				Construction	V V V
S12.99	 Chemical Waste Lubricants, waste oils and other chemical wastes would be generated during the maintenance of vehicles and mechanical equipments. Used lubricants shall be collected and stored in individual containers which are fully labelled in English and Chinese and stored in a designated secure place. 	To clearly label the chemical waste at works areas	Contractor	Work Sites	Construction Phase	N/A
S12.100	Collection and Disposal of Chemical Waste A trip-ticket system shall be operated in accordance with the Waste Disposal (Chemical Waste) (General) Regulation to monitor all movements of chemical waste. The Contractor shall employ a licensed collector to transport and dispose of the chemical wastes, to either the approved CWTC at Tsing Yi, or another licensed facility, in accordance with the Waste Disposal (Chemical Waste) (General) Regulation.	To monitor the generation, reuse and disposal of chemical waste	Contractor	Work Sites	Construction Phase	N/A
S12.101	General Refuse General refuse shall be stored in enclosed bins or compaction units separate from C&D materials and chemical waste. A reputable waste collector shall be employed by the contractor to remove general refuse from the site, separately from C&D materials and chemical wastes. Preferably, an enclosed and covered area shall be provided to reduce the occurrence of wind-blown light material.	To properly store and separate from other C&D materials for subsequent collection and disposal	Contractor	Work Sites	Construction Phase	V
S12.102	General Refuse (con't) The recyclable component of general refuse, such as aluminum cans, paper and cleansed plastic containers shall be separated from other waste. Provision and collection of recycling bins for different types of recyclable waste shall be set up by the Contractor. The Contractor shall also be responsible for arranging recycling companies to collect these materials.	To facilitate recycling of recyclable portions of refuse	Contractor	Work Sites	Construction Phase	V
S12.103	General Refuse (con't) The Contractor shall carry out an education programme for workers in avoiding, reducing, reusing and recycling of materials generation. Posters and leaflets advising on the use of the bins shall also be provided in the sites as reminders.	To raise workers' awareness on recycling issue	Contractor	Work Sites	Construction Phase	V

EIA Ref. / EM&A Log Ref.	Recommended Mitigation Measures	Objectives of the Recommended Measures & Main Concern to Address	Who to implement the measures?	Location of the measure	When to implement the measures?	Implementation Status
/	Accidental spillage	To minimize potential	Contractor	Work Sites	Construction	
	To prevent accidental spillage of chemicals, the following is recommended:	adverse environmental			Phase	
	 Proper storage and handling facilities will be provided. 	impacts arising from				@
	 All the tanks, containers, storage area will be bunded and the locations will be locked as far as possible from the sensitive watercourse and stormwater drains. 	accidental spillage				V
	 The contractor will register as a chemical waste producer if chemical wastes would be generated. Storage of chemical waste arising from the construction activities will be stored with suitable labels and warnings. 					V
	• Disposal of chemical wastes will be conducted in compliance with the requirements as stated in the Waste disposal (Chemical Waste) (General) Regulation.					V

Legend: V = implemented;

x= not implemented;@= partially implemented;N/A= not applicable

Annex C

Cumulative Statistics on Complaints, Notification of Summons and Successful Prosecutions

Annex C

Cumulative Statistics on Complaints, Notification of Summons and Successful Prosecutions

	Date received	Subject	Status	Total no. received in this month	Total no. received since project commencement
Environmental complaints		-		0	0
Notification of summons				0	0
Successful prosecutions				0	0

Annex D

Monthly Summary Waste Flow Table

Annex D1 Monthly Summary Waste Flow Table (Note 3)

Month		Actual Quantities of Inert C&D Materials Generated Monthly (Note 1)													Non-inert C&) Generated	D Materials	(i.e. C&D	Actual Quantities of Contaminated Soil Monthly	Actual Quantities of Land-based Sediment Monthly			Actual Quantities of Marine-based sediment Monthly		
			Generated	I		Disposed					Reused			Recycled			osed	Reused	Reused	d Disposed		Disposed		
	Fill Artificial Material			rial	Total	Disposed as Public	Disposed as Public	Disposed	Total	Reused in	Reused in	Total		Paper/		Chemical	General	Reused in the	Reused in the Contract		Disposed at Designated Site		Disposed at Designated Site	
	Soil and Rock	Broken Concrete	Asphalt	Building Derbis	Quantity Generated	Fills at TKO137	Fills at TM38	as Public Fills at CWPFBP	Quantity Disposal	the Contract		Quantity Reused		cardboard packaging	Plastics	Waste	Refuse (Note 2)	Contract	Type 1 (Cat. L)	Type 1 (Cat. M _p)	Type 2 (Cat. M _f , Cat. H)	Type 1 (Cat. L, Cat. M _p)	Type 2 (Cat. M _f , Cat. H, Cat. H _n)	Type 3 (Cat. H _f)
Unit	('000m ³)	('000m ³)	('000m ³)	('000m ³)	('000m ³)	('000m ³)	('000m ³)	('000m ³)	('000m ³)	('000m ³)	('000m ³)	('000m ³)	('000Kg)	('000Kg)	('000Kg)	('000L)	('000Kg)	('000m ³)	('000m ³)	('000m ³)	('000m ³)	('000m ³)	('000m ³)	('000m ³)
Jan	0.000	0.000	0.000	0.000	0.000	0.000	0.000	0.000	0.000	0.000	0.000	0.000	0.000	0.000	0.000	0.000	0.000	0.000	0.000	0.000	0.000	0.000	0.000	0.000
Feb	0.000	0.000	0.000	0.000	0.000	0.000	0.000	0.000	0.000	0.000	0.000	0.000	0.000	0.000	0.000	0.000	0.000	0.000	0.000	0.000	0.000	0.000	0.000	0.000
Mar	0.000	0.000	0.000	0.000	0.000	0.000	0.000	0.000	0.000	0.000	0.000	0.000	0.000	0.000	0.000	0.000	0.000	0.000	0.000	0.000	0.000	0.000	0.000	0.000
Apr	0.000	0.000	0.000	0.000	0.000	0.000	0.000	0.000	0.000	0.000	0.000	0.000	0.000	0.000	0.000	0.000	0.000	0.000	0.000	0.000	0.000	0.000	0.000	0.000
May	0.000	0.000	0.000	0.000	0.000	0.000	0.000	0.000	0.000	0.000	0.000	0.000	0.000	0.000	0.000	0.000	0.000	0.000	0.000	0.000	0.000	0.000	0.000	0.000
Jun	0.000	0.000	0.000	0.000	0.000	0.000	0.000	0.000	0.000	0.000	0.000	0.000	0.000	0.000	0.000	0.000	0.000	0.000	0.000	0.000	0.000	0.000	0.000	0.000
SUB-TOTAL	0.000	0.000	0.000	0.000	0.000	0.000	0.000	0.000	0.000	0.000	0.000	0.000	0.000	0.000	0.000	0.000	0.000	0.000	0.000	0.000	0.000	0.000	0.000	0.000
Jul	0.000	0.000	0.000	0.000	0.000	0.000	0.000	0.000	0.000	0.000	0.000	0.000	0.000	0.000	0.000	0.000	0.000	0.000	0.000	0.000	0.000	0.000	0.000	0.000
Aug	0.000	0.000	0.000	0.000	0.000	0.000	0.000	0.000	0.000	0.000	0.000	0.000	0.000	0.000	0.000	0.000	0.000	0.000	0.000	0.000	0.000	0.000	0.000	0.000
Sep	0.000	0.000	0.000	0.000	0.000	0.000	0.000	0.000	0.000	0.000	0.000	0.000	0.000	0.000	0.000	0.000	0.000	0.000	0.000	0.000	0.000	0.000	0.000	0.000
Oct																								
Nov																								
Dec																								
CUMULATIVE TOTAL	0.000	0.000	0.000	0.000	0.000	0.000	0.000	0.000	0.000	0.000	0.000	0.000	0.000	0.000	0.000	0.000	0.000	0.000	0.000	0.000	0.000	0.000	0.000	0.000

Monthly Summary Waste Flow Table for 2021 - (Central Kowloon Route - Kai Tak West)(Gammon Construction Limited)

1. Assume the density of fill is 2 ton/m³.

2. Refuse disposed to NENT landfill.

3. The data presented in this waste flow table only included the waste generated from Kai Tak Barging Facility under FEP-01/436/2012/F, other data presented under the related Further Environmental Permit (FEP-01/457/2013/C).

Notes:

Annex D2 Monthly Summary Waste Flow Table (Note 3)

Monthly Summary Waste Flow Table for 2021 - (Kai Tak Sports Park)(Hip Hing Engineering Co Ltd)

		Actual Quantities of Inert C&D Materials Generated Monthly (Note 1)													Non-inert C8) Generated	D Materials	(i.e. C&D	Actual Quantities of Contaminated Soil Monthly	ted Sediment Monthly			Actual Quantities of Marine-based sediment Monthly			
			Generate	ed			Disposed				Reused			Recycled			osed	Reused	Reused	Disposed		Disposed			
Month	Fill Material		Artificial Material		Total	Disposed	Disposed	Disposed	Total	Reused in	Reused in	Total		Paper/			General		Reused in the Contract		t Designated lite	Disposed at Designated Site			
	Soil and Rock	Broken Concrete	Asphalt	Building Derbis	Quantity Generated	as Public Fills at TKO137	as Public Fills at TM38	as Public Fills at CWPFBP	Quantity Disposal	the Contract	Other Projects	Quantity Reused	Metals	cardboard packaging	Plastics	Chemical Waste	Refuse (Note 2)	Reused in the Contract	Type 1 (Cat. L)	Type 1 (Cat. M _p)	Type 2 (Cat. M _f , Cat. H)	Type 1 (Cat. L, Cat. M _p)	Type 2 (Cat. M _f , Cat. H, Cat. H _p)	Type 3 (Cat. H _f)	
Unit	('000m ³)	('000m ³)	('000m ³)	('000m ³)	('000m ³)	('000m ³)	('000m ³)	('000m ³)	('000m ³)	('000m ³)	('000m ³)	('000m ³)	('000Kg)	('000Kg)	('000Kg)	('000L)	('000Kg)	('000m ³)	('000m ³)	('000m ³)	('000m ³)	('000m ³)	('000m ³)	('000m ³)	
Jan	0.000	0.000	0.000	0.000	0.000	0.000	0.000	0.000	0.000	0.000	0.000	0.000	0.000	0.000	0.000	0.000	0.000	0.000	0.000	0.000	0.000	0.000	0.000	0.000	
Feb	0.000	0.000	0.000	0.000	0.000	0.000	0.000	0.000	0.000	0.000	0.000	0.000	0.000	0.000	0.000	0.000	0.000	0.000	0.000	0.000	0.000	0.000	0.000	0.000	
Mar	0.000	0.000	0.000	0.000	0.000	0.000	0.000	0.000	0.000	0.000	0.000	0.000	0.000	0.000	0.000	0.000	0.000	0.000	0.000	0.000	0.000	0.000	0.000	0.000	
Apr	0.000	0.000	0.000	0.000	0.000	0.000	0.000	0.000	0.000	0.000	0.000	0.000	0.000	0.000	0.000	0.000	0.000	0.000	0.000	0.000	0.000	0.000	0.000	0.000	
May	0.000	0.000	0.000	0.000	0.000	0.000	0.000	0.000	0.000	0.000	0.000	0.000	0.000	0.000	0.000	0.000	0.000	0.000	0.000	0.000	0.000	0.000	0.000	0.000	
Jun	0.000	0.000	0.000	0.000	0.000	0.000	0.000	0.000	0.000	0.000	0.000	0.000	0.000	0.000	0.000	0.000	0.000	0.000	0.000	0.000	0.000	0.000	0.000	0.000	
SUB-TOTAL	0.000	0.000	0.000	0.000	0.000	0.000	0.000	0.000	0.000	0.000	0.000	0.000	0.000	0.000	0.000	0.000	0.000	0.000	0.000	0.000	0.000	0.000	0.000	0.000	
Jul	0.000	0.000	0.000	0.000	0.000	0.000	0.000	0.000	0.000	0.000	0.000	0.000	0.000	0.000	0.000	0.000	0.000	0.000	0.000	0.000	0.000	0.000	0.000	0.000	
Aug	0.000	0.000	0.000	0.000	0.000	0.000	0.000	0.000	0.000	0.000	0.000	0.000	0.000	0.000	0.000	0.000	0.000	0.000	0.000	0.000	0.000	0.000	0.000	0.000	
Sep	0.000	0.000	0.000	0.000	0.000	0.000	0.000	0.000	0.000	0.000	0.000	0.000	0.000	0.000	0.000	0.000	0.000	0.000	0.000	0.000	0.000	0.000	0.000	0.000	
Oct																									
Nov																									
Dec																									
CUMULATIVE TOTAL	0.000	0.000	0.000	0.000	0.000	0.000	0.000	0.000	0.000	0.000	0.000	0.000	0.000	0.000	0.000	0.000	0.000	0.000	0.000	0.000	0.000	0.000	0.000	0.000	

Notes: 1. Assume the density of fill is 2 ton/m³.

2. Refuse disposed to NENT landfill.

The data presented in this waste flow table only included the waste generated from Kai Tak Barging Facility under FEP-01/436/2012/F, other data presented under the related Environmental Permit (EP-3. 554/2017).

Annex D3 Monthly Summary Waste Flow Table (Note 3)

Month		Actual Quantities of Inert C&D Materials Generated Monthly (Note 1)												uantities of N Wastes)	Ion-inert C& Generated		(i.e. C&D	Actual Quantities of Contaminated Soil Monthly	·			Actual Quantities of Marine-based Sediment Monthly			
			Generate	d			Disp	osed			Reused			Recycled			osed	Reused	Reused	Disp	osed	Disposed			
	Fill Artificial Material			Total	Disposed as Public	Disposed	Disposed as Public	Total	Reused in	Reused in	Total		Paper/		Chemical	General	Reused in the	Reused in the Contract		t Designated ite	Disposed at Designated Site				
	Soil and Rock	Broken Concrete	Asphalt	Building Derbis	Quantity Generated	Fills at TKO137	as Public Fills at TM38	as Public Fills at CWPFBP	Quantity Disposal	the Contract		Quantity Reused	Metals	cardboard packaging	Plastics	Waste	Refuse (Note 2)	Contract	Type 1 (Cat. L)	Type 1 (Cat. M _p)	Type 2 (Cat. M _f , Cat. H)	Type 1 (Cat. L, Cat. M _p)	Type 2 (Cat. M _f , Cat. H, Cat. H _o)	Type 3 (Cat. H _f)	
Unit	('000m ³)	('000m ³)	('000m ³)	('000m ³)	('000m ³)	('000m ³)	('000m ³)	('000m ³)	('000m ³)	('000m ³)	('000m ³)	('000m ³)	('000Kg)	('000Kg)	('000Kg)	('000L)	('000Kg)	('000m ³)	('000m ³)	('000m ³)	('000m ³)	('000m ³)	('000m ³)	('000m ³)	
Jan	0.000	0.000	0.000	0.000	0.000	0.000	0.000	0.000	0.000	0.000	0.000	0.000	0.000	0.000	0.000	0.000	0.000	0.000	0.000	0.000	0.000	0.000	0.000	0.000	
Feb	0.000	0.000	0.000	0.000	0.000	0.000	0.000	0.000	0.000	0.000	0.000	0.000	0.000	0.000	0.000	0.000	0.000	0.000	0.000	0.000	0.000	0.000	0.000	0.000	
Mar	0.000	0.000	0.000	0.000	0.000	0.000	0.000	0.000	0.000	0.000	0.000	0.000	0.000	0.000	0.000	0.000	0.000	0.000	0.000	0.000	0.000	0.000	0.000	0.000	
Apr	0.000	0.000	0.000	0.000	0.000	0.000	0.000	0.000	0.000	0.000	0.000	0.000	0.000	0.000	0.000	0.000	0.000	0.000	0.000	0.000	0.000	0.000	0.000	0.000	
May	0.000	0.000	0.000	0.000	0.000	0.000	0.000	0.000	0.000	0.000	0.000	0.000	0.000	0.000	0.000	0.000	0.000	0.000	0.000	0.000	0.000	0.000	0.000	0.000	
Jun	0.000	0.000	0.000	0.000	0.000	0.000	0.000	0.000	0.000	0.000	0.000	0.000	0.000	0.000	0.000	0.000	0.000	0.000	0.000	0.000	0.000	0.000	0.000	0.000	
SUB-TOTAL	0.000	0.000	0.000	0.000	0.000	0.000	0.000	0.000	0.000	0.000	0.000	0.000	0.000	0.000	0.000	0.000	0.000	0.000	0.000	0.000	0.000	0.000	0.000	0.000	
Jul	0.000	0.000	0.000	0.000	0.000	0.000	0.000	0.000	0.000	0.000	0.000	0.000	0.000	0.000	0.000	0.000	0.000	0.000	0.000	0.000	0.000	0.000	0.000	0.000	
Aug	0.000	0.000	0.000	0.000	0.000	0.000	0.000	0.000	0.000	0.000	0.000	0.000	0.000	0.000	0.000	0.000	0.000	0.000	0.000	0.000	0.000	0.000	0.000	0.000	
Sep	0.000	0.000	0.000	0.000	0.000	0.000	0.000	0.000	0.000	0.000	0.000	0.000	0.000	0.000	0.000	0.000	0.000	0.000	0.000	0.000	0.000	0.000	0.000	0.000	
Oct																									
Nov																									
Dec																									
CUMULATIVE TOTAL	0.000	0.000	0.000	0.000	0.000	0.000	0.000	0.000	0.000	0.000	0.000	0.000	0.000	0.000	0.000	0.000	0.000	0.000	0.000	0.000	0.000	0.000	0.000	0.000	

Monthly Summary Waste Flow Table for 2021 - (Central Kowloon Route - Central Tunnel)(Bouygues Travaux Publics)

1. Assume the density of fill is 2 ton/m³.

2. Refuse disposed to NENT landfill.

3. The data presented in this waste flow table only included the waste generated from Kai Tak Barging Facility under FEP-01/436/2012/F, other data presented under the related Environmental Permit (EP-457/2013/C).

Notes: